

# 58.47 acres- \$169,563 (**\$2,900/AC**) 31.94 acres- \$124,566 (**\$3,900/AC**) 26.53 acres- \$103,467 (**\$3,900/AC**)

LAND & DEVELOPMENT CO.

Licensed Real Estate Broker

- WATCH YOUR MONEY GROW!!!
- PLANTED PINE with nice Live
  Oaks mixed throughout
- Over 1/3 mile of Paved Road Frontage.
- Mostly HIGH & DRY!!!
- Only minutes to the Gulf of Mexico for phenomenal fishing & approximately 1/2 mile to Goethe State Forest for great Hunting & Trail Riding.
- www.mcbrideland.com

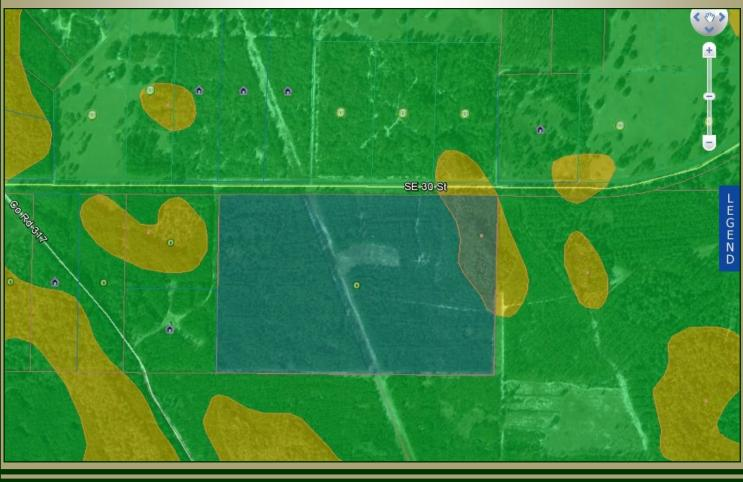
- Short Drive to Henry Beck Park
- Property is comprised primarily of planted Pine with a mix of some Natural Hardwoods throughout.
- Great interior road system.
- Tax Parcel ID #02601-000-000 (2012 RE Taxes = \$203.48)
- Buy all or part, possible owner financing available..

Office (352) 401-3755 Fax (352) 401-3757 Mobile (352) 362-5226

## AERIAL - GULF HAMMOCK PARADISE



100 YR FLOOD PLAIN - GULF HAMMOCK PARADISE



#### Boundary Survey

in Section 14, Township 14 South, Range 16 East, Levy County, Florida.

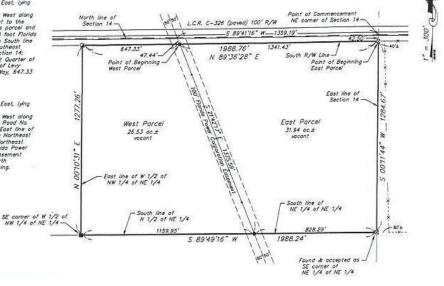
#### Description:

<u>escription:</u> West Parcel: A portion of the Northeast Duarter of Section 14, Tamship 14 South, Range 16 East, Jyng South of Levy County Road No. 326, Levy County, Ranka, described as follows: Commencing at the Northeast corner of sould Section 14, thence South 894116' West along the North line of Section 14, 1393-19 feet thence South 2142177' East 47.44 feet to the Souther Algorit of Way of Levy County Road No. 326, the Northeast corner of this porcel and the Point of Beginning. Thence South 2142177' East along the centerline of a 100 foot Florido Power Corporation eosement 1375.59 feet, thence South 894196' West along the South Ring Algorithm and the Point of Beginning. Thence South 2142177' East along the Center of this point bill of the North Half of the Northeast Cuarter of Section 14, 1159,35 feet to the SouthBerlie of the North Half of the Northeast Cuarter of the Northeast Courter of Section 14; thence North 007031' East along the East line of the West Half of the Northeast Courter of the North Algorithm 183'526' East along the Southerly Right of Way, 647.33 feet to the Point of Beginning. Soil parcel contains 26.53 acres, more or less.

#### East Parcel:

Legend:

East Parcel: A partion of the Northeast Quarter of Section 14, Township 14 South, Ronge 18 East, Jrhg South of Lery County Road No. 326, Lery County, Florida, described as follows: Commencing at the Northeast corner of sold Section 14, thenes South OCT Unity Road No. 14, East like of Section 14, AdS. these to conthus South ODT OTTAT West origing the Section 14, 125467 feet to the Southeast corner of the Northeast Quarter of the Northeast Quarter of Section 14, therees South B97316' West doing the South into of the Northeast Quarter of Section 14, therees South B97316' West doing the South into of the Northeast Quarter of Section 14, therees South B97316' West doing the South into of the Northeast Quarter of Section 14, therees North 27127' West doing the South into of the Northeast Quarter of Section 14, therees North 27127' West doing the contenties of sold accement. 137535 feet to the South Right of Way J341.31 feet to the Point of Beginning. Soid parcel contains 31.54 ocres, more or less.



Certification:

I hereby certify that this is a true and correct representation of a survey mode under my responsible direction and supervision that meets the miximum technical standards such that by the Board of Professional Surveyors and Mappers in Chapter G1017-6, Fiorida Administrative Code, pursuant to Section 472.027, Fiorida Statutes.

fM Cost. Doniel M. Croft, P.U.S. Florida Certification No. 2001

3-15-06

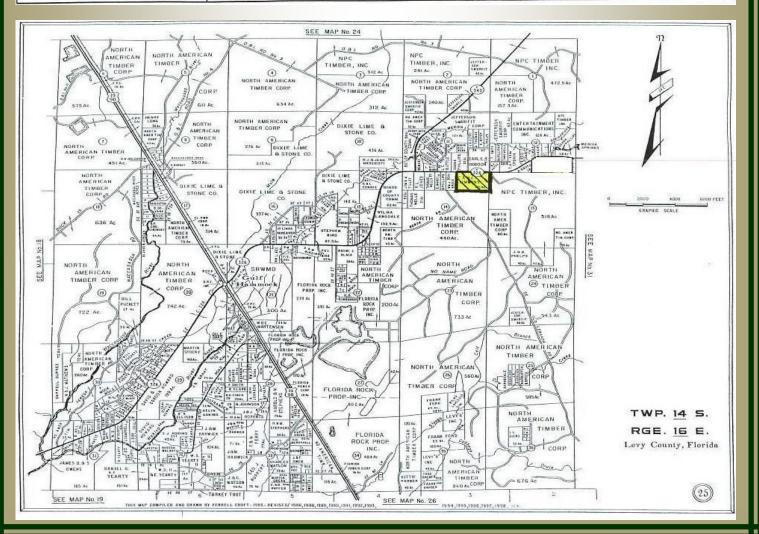
C06-057-W

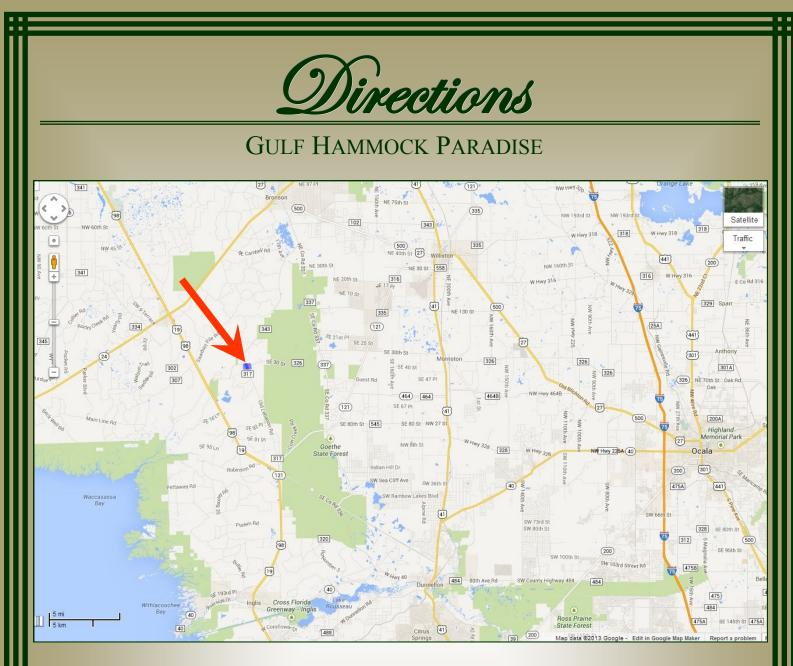
#### Survey Notes:

- (1) Not voil without the signature and the original raised seel of a Rinkds licensed surveyor and mapow. (1) Not voil without the signature and the original raised seel of a Rinkds licensed surveyor, man and mapow. (2) The bearings shown hereon are referenced to an assumed bearing of M 83/32/8° E, along the South right of way line of L.C.P. C-328. (2) No search of the public records was done by Daniel M. Cont Land Yuryon, Inicianse of easements will be shown hereon, but no certification is given that easements, dee not shown on this survey that may be found in the public records of Levy County. Planta. (3) there may be taken hereon is not ranvered by anotherismon links inverse.

Legendi: 4:4\* Concrete Monument found, no identification 4:\*\* Concrete Monument found, disk PLS 2001 2: 4:\*\* Concrete Monument found, disk PLS 2001 1:\*\*\* Concrete Monument found, disk PLS 2018 1:\*\*\*\* Concrete Mon Rod found, cop PLS 4113 --\*\*\* County Ro Rod found Surveyor R/W Right of Way.

5) The survey depicted nereon is not covered by professiona	a moonly macronce.			
Daniel M. Gront Lund Surveying me.	FIELD DATE: 14 Mor 2006			
	DWG. DATE: 15 Nor 2005			
	FIELD BOOK(S): GPS	DATE	REVISION	





### From Ocala:

North on US Highway 27 until you reach the intersection of US Highway 27 and Highway 326 in Blitchton. Make a Left (heading West) on Highway 326. Property is located on the Left (south side of Hwy 326) approximately 20 miles from US Highway 27. Signs visible from road.

### Contact Nathan Garcia at McBride Land to make an appointment to view this incredible property!

Office (352) 401-3755 Mobile (352) 3632-5226