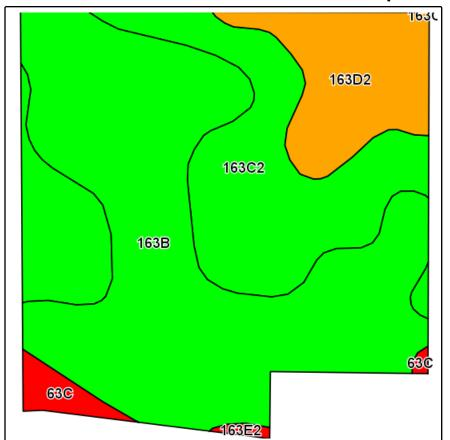
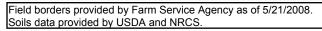
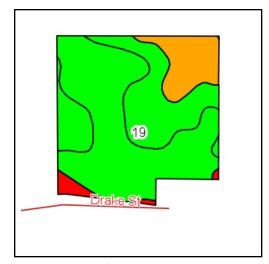
## Soils Map-CSR2







State: Iowa
County: Marion
Location: 19-77N-21W
Township: Pleasant Grove

Acres: **37.9** 

Date: 10/29/2012







©AgriData, Inc 2012 www.AgriDataInc.com

			t www.ngnbatano.com				
Code	Soil Description				Non-Irr Class	CSR2**	
163B	Fayette silt loam, 2 to 5 percent slopes	20.6	54.1%		lle	80	
163C2	Fayette silt loam, 5 to 9 percent slopes, moderately eroded	11.5	30.4%		IIIe	70	
163D2	Fayette silt loam, 9 to 14 percent slopes, moderately eroded	4.8	12.8%		IIIe	46	
63C	Chelsea loamy fine sand, 5 to 9 percent slopes	0.9	2.3%		IVs	10	
163E2	Fayette silt loam, 14 to 18 percent slopes, moderately eroded	0.1	0.4%		IVe	34	
Weighted Average						70.8	

<sup>\*\*</sup>These values could be either CSR or CSR2 until updates are completed by October 1, 2012. To confirm value status, run a CSR map and compare values. If they are identical to the CSR2 map, the map reflects CSR values, if they are different, the map reflects CSR2 values