

700 6th Ave., DeWitt, IA 52742 Phone: 563-659-8185 Fax: 563-659-8189 www.totalrealtyco.com



# We are pleased to present: 25 acres MOL in Knox County, Illinois TOTAL ACRES: 25 @105 000

| PRICE:            | \$195,000   |  |  |  |  |  |  |  |
|-------------------|---|--|--|--|--|--|--|--|
| Price Per Acre:   | \$7,800   |  |  |  |  |  |  |  |
| Owner:            | Total Realty 401(K) Savings Plan FBO: Tami Guy,<br>DeWitt Bank & Trust, Custodian |  |  |  |  |  |  |  |
| Operator:         | Hohenbery   |  |  |  |  |  |  |  |
| County & State:   | Knox Co., IL  |  |  |  |  |  |  |  |
| Location:         | Gilson, Il.   |  |  |  |  |  |  |  |
| Possession Date:  | To be agreed  |  |  |  |  |  |  |  |
| Drainage Info:    | Natural & Tile  |  |  |  |  |  |  |  |
| Average PI:       | 131   |  |  |  |  |  |  |  |
| Taxable Acres:    |   |  |  |  |  |  |  |  |
| Net RE Taxes:     | \$431.16  |  |  |  |  |  |  |  |
| Taxes payable in: | 2012  |  |  |  |  |  |  |  |
| Topography:       | level   |  |  |  |  |  |  |  |

DDICE.

# Legal Description:

Part Northeast 1/4 (North of Burlington Northwest Rail Road), Section 18, Township 10 North, Range 3 East of the 4th P.M. See attached map.

### **Comments & Building Information:**

Quality farm in Knox Co., IL. Hard surface frontage. \$8,000 of tile added to the farm fall of 2011. Mostly Osco, Ipava soils.



|              | <u>F.S.A. Information:</u> |                |      |  |  |  |  |  |
|--------------|----------------------------|----------------|------|--|--|--|--|--|
| Farmland:    | 25                         | Corn Base:     | 19.6 |  |  |  |  |  |
| Crop Acres:  | 23.6                       | Corn Yield:    | 10   |  |  |  |  |  |
| CRP Acres:   |                            | Soybean Base:  | 4    |  |  |  |  |  |
| Wheat Base:  |                            | Soybean Yield: | 30   |  |  |  |  |  |
| Wheat Yield: |                            |                |      |  |  |  |  |  |

### Approximate Breakdown of Acres:

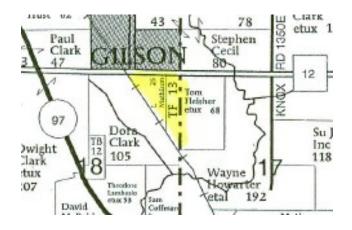
| Total Acres:    | 25   |
|-----------------|------|
| Tillable Acres: | 23.6 |
| CRP Acres:      |      |
| Farmstead:      |      |
| Roads:          | 1.4  |
| Waterways:      |      |
| Timber:         |      |
| Pasture:        |      |
|                 |      |

#### To Contact Listing Agent:


Douglas R. Yegge 563-320-9900

### Lease/CRP Information:

Leased for the 2012 crop year at \$7,000. All rent paid March 1.

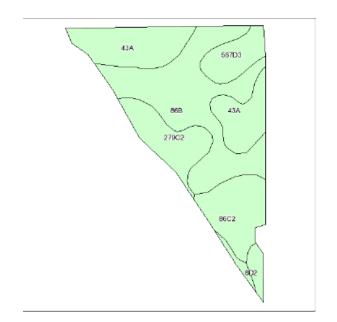


The Information gathered for this brochure is from sources deemed reliable but can not be guaranteed by Total Realty Co. or its employees.



### We are pleased to present: 25 acres MOL in Knox County, Illinois





| Code             | Soil Description   | Acres | Percent<br>of field | Subsoil<br>rooting a |       | Soybeans<br>Bu/A | Wheat<br>Bu/A | Oats<br>Bu/A b |      | Alfalfa<br>d hay,<br>T/A | Grass-legume e<br>hay, T/A | Crop productivity<br>index for<br>optimum<br>management |
|------------------|--|-------|---------------------|----------------------|-------|------------------|---------------|----------------|------|--------------------------|----------------------------|---|
| **86B            | Osco silt loam, 2 to<br>5 percent slopes                                   | 8.9   | 37.5%               | FAV                  | **189 | **59             | **74          | **101          | 0    | **6.83                   | 0.00                       | **140   |
| 43A              | lpava silt loam, 0 to<br>2 percent slopes                                  | 5.8   | 24.7%               | FAV                  | 191   | 62               | 77            | 100            | 0    | 0.00                     | 5.90                       | 142   |
| **86C2           | Osco silt loam, 5 to<br>10 percent slopes,<br>eroded                       | 3.3   | 14.0%               | FAV                  | **178 | **56             | **70          | **95           | 0    | **6.42                   | 0.00                       | **131   |
| **279C2          | Rozetta silt loam, 5<br>to 10 percent<br>slopes, eroded                    | 3.2   | 13.4%               | FAV                  | **153 | **47             | **60          | **78           | 0    | **4.90                   | 0.00                       | **112   |
| **567D3          | Elkhart silty clay<br>loam, 10 to 18<br>percent slopes,<br>severely eroded | 1.9   | 8.1%                | FAV                  | **139 | **44             | **53          | **66           | 0    | **4.27                   | 0.00                       | **101   |
| **8D2            | Hickory silt loam,<br>10 to 18 percent<br>slopes, eroded                   | 0.5   | 2.3%                | FAV                  | **108 | **36             | **44          | **50           | 0    | *"3.58                   | 0.00                       | **82  |
| Weighted Average |  |       |                     | 177.2                | 56    | 69.9             | 92.8          | 0              | 4.54 | 1.46                     | 131                        |   |



The Information gathered for this brochure is from sources deemed reliable but can not be guaranteed by Total Realty Co. or its employees.