MAPS, DRIVES & DISTANCES

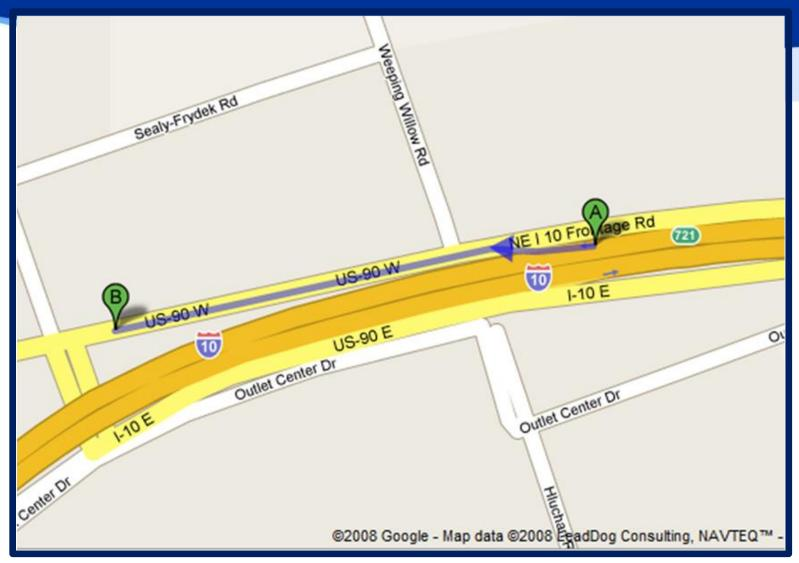


SOUTHWEST PARTNERS



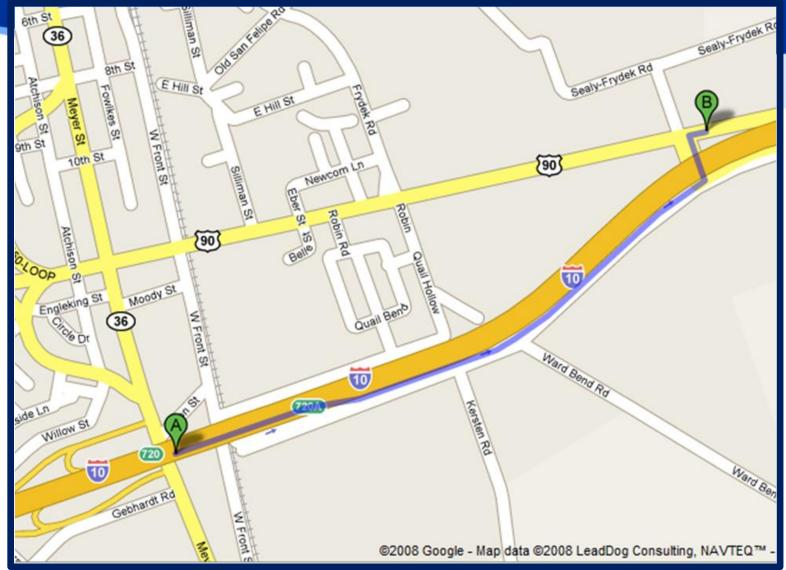


Google map from I 10 westbound local exit from Houston/Katy



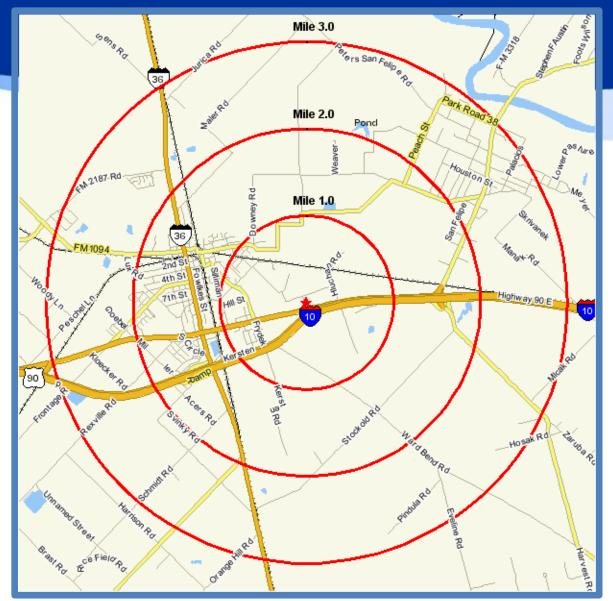


Google map from I 10 eastbound local exit from San Antonio





Radial map at 1, 3 and 5 mile radiuses



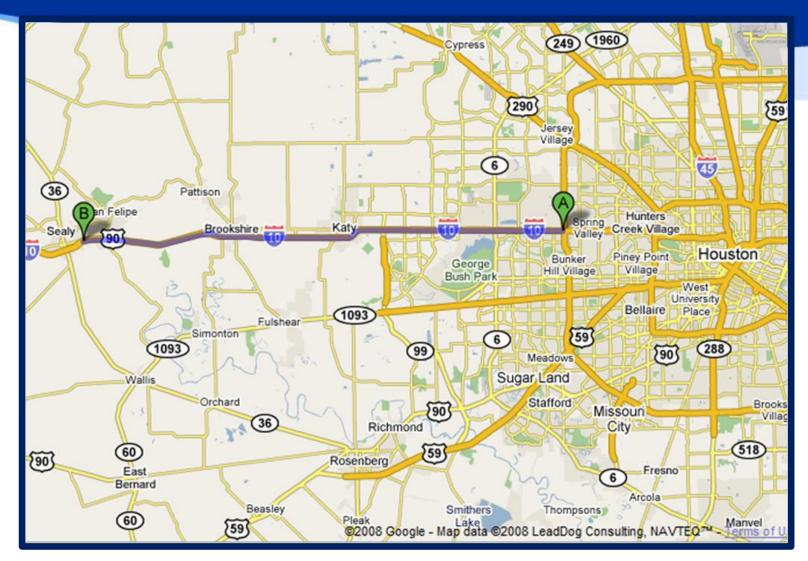


35-mile radius driving times and driving distances

		Driving	
#	Location	Miles	Minutes
1	Brookshire	10.8	12
2	Cat Spring	14.8	21
3	Bellville	15.9	21
4	Eagle Lake	18.8	22
5	Katy	19.5	21
6	Columbus	25.5	28
7	Rosenberg	30.6	40
8	Hempstead	30.8	40
9	Brenham	33.9	49
10	Wharton	36.2	47
11	Hockley	36.9	48



Google map from Interstate 10 W & Beltway 34.5miles and about 34 minutes





Houston access driving times and driving distances from key locations

		Driving	
#	Location	Miles	Minutes
1	Katy Mills Mall	20.4	23
2	I 10 W and Beltway N	33.9	33
3	Rosenberg	30.6	40
4	Galleria Mall	41.7	48
5	Downtown	47.9	49
6	Sugar Land	47.1	51
7	Willowbrook Mall	49.5	55
8	Houston Hobby	58.4	66
9	Bush Intercontinental	62.6	68
10	The Woodlands	69	70
11	Pearland	66.5	72



Google map from Sugar Land 39.3 miles and about 46 minutes

