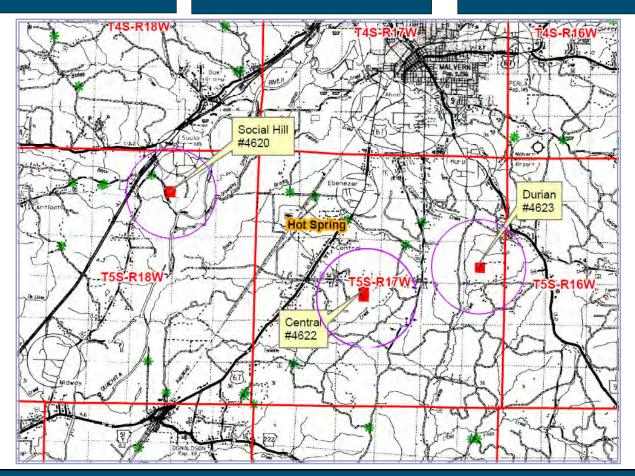
Kingwood Forestry Services, Inc. Notice of Land Sales

- Three (3) Timbered Tracts Offered Together or Separately - in Hot Spring County, Arkansas

Social Hill Tract Listing #4620 ±40 Acres Central Tract Listing #4622 ±80 Acres Durian Tract Listing #4623 ±40 Acres



Bids may be Submitted for Any or All Tracts

Bid Date: Friday, April 27, 2018 @ 10:00 a.m.

www.kingwoodforestry.com

P.O. Box 65 No. 4 Executive Circle **Arkadelphia, AR 71923** (870)246-5757 FAX 1-870-246-3341

E-mail: arkadelphia@kingwoodforestry.com



See Method of Sale and Conditions of Sale Within this Notice

Social Hill Tract Listing #4620 - 40± Acres

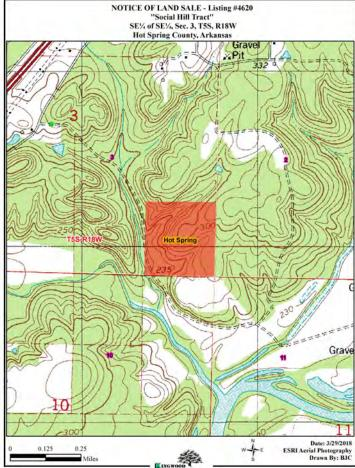
The Social Hill Tract (Listing #4620) is located seven (7) miles southwest of Malvern and is described as SE½ of SE½, Section 3, Township 5 South, Range 18 West, containing 40 acres, more or less, Hot Spring County, Arkansas (see attached maps). Timber consists of ± 12 acres of 1990 pine plantation and ± 28 acres of 2008 pine plantation. Access is via gated woods road from Midway Road. Lock on gate opens with combo 5-7-5-7. Terrain is gently rolling.

Kingwood Forestry conducted an inventory of merchantable timber (one plot/point per acre) in March, 2018. Based on the inventory, estimated tree counts & timber volumes* are as follows (12 timbered acres):

| Pine Sawtimber: | 423 Trees | 37,543 Board Feet | 316 Tons |
|--------------------|-------------|-------------------|----------|
| Pine Chip n' Saw: | 495 Trees | 19,641 Board Feet | 232 Tons |
| Pine Pulpwood: | 3,020 Trees | | 670 Tons |
| Pine Topwood: | | | 123 Tons |
| Hardwood Pulpwood: | 497 Trees | | 102 Tons |



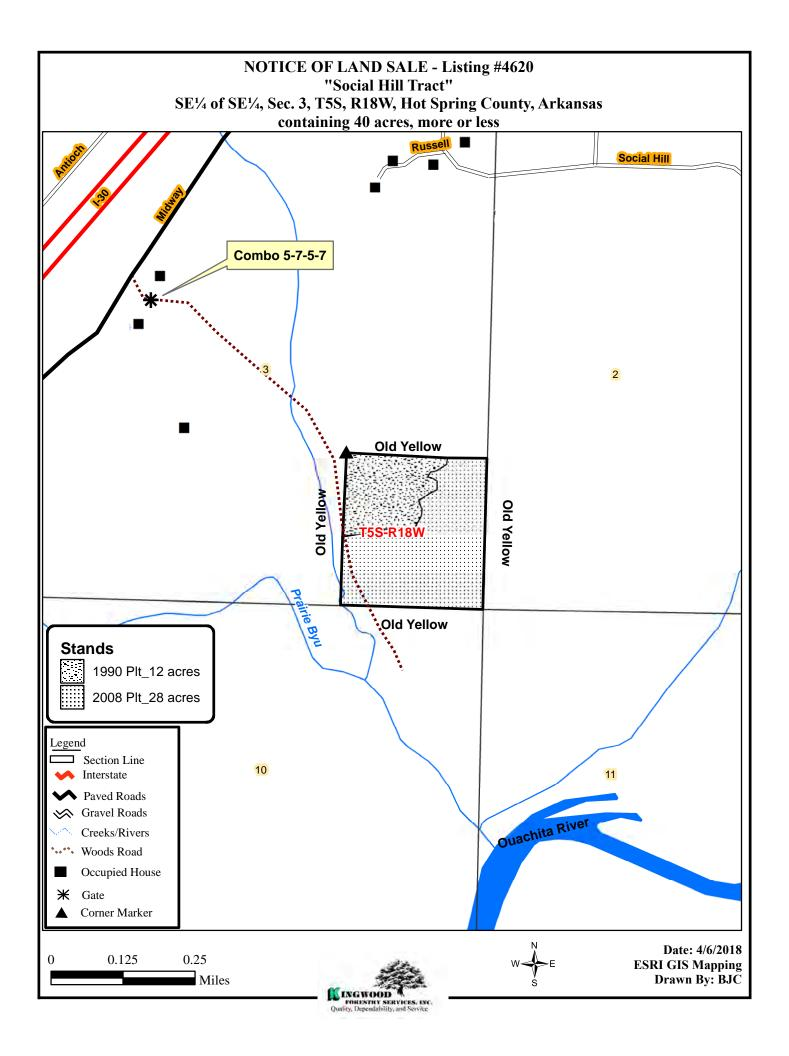




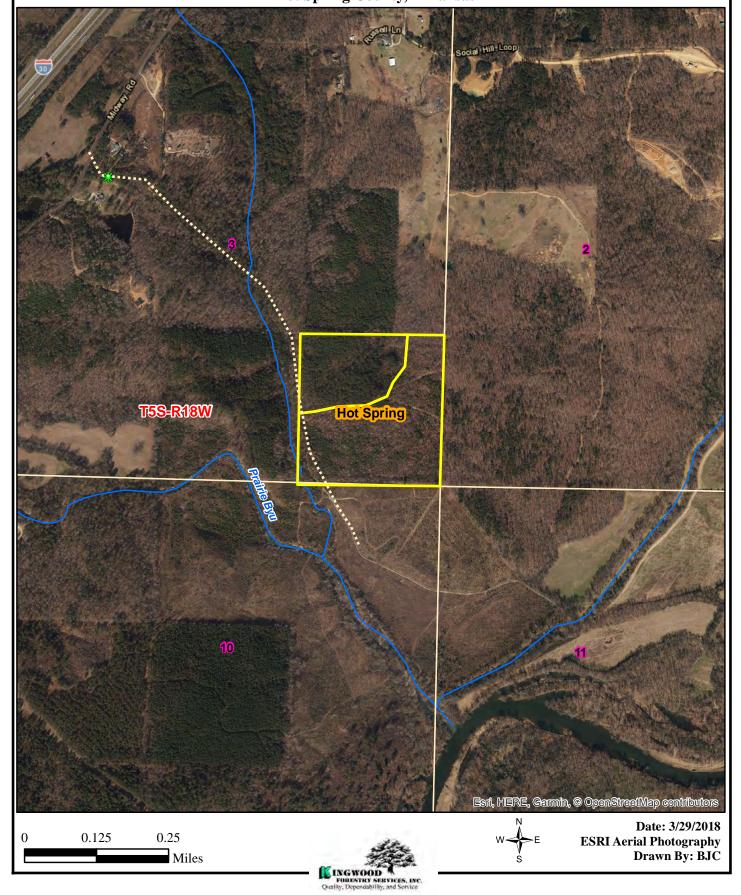
*Due to variations in cruising methods, utilization standards, and scaling practices, tree counts and volume estimates cannot be guaranteed. Volume reports in Tons and Board Feet (tree counts by species, diameter, height) are available on our website at: http://www.kingwoodforestry.com/real-estate.html

Bids may be submitted for any or all tracts. Bid Date: Friday, April 27, 2018 @ 10:00 a.m.

www.kingwoodforestry.com

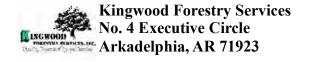


NOTICE OF LAND SALE - Listing #4620 "Social Hill Tract" SE¼ of SE¼, Sec. 3, T5S, R18W Hot Spring County, Arkansas



NOTICE OF LAND SALE - Listing #4620 "Social Hill Tract" SE1/4 of SE1/4, Sec. 3, T5S, R18W **Hot Spring County, Arkansas** Grave ∝Pit **Hot Spring** Grave Date: 3/29/2018 0.25 0.125 ESRI Aerial Photography Drawn By: BJC Miles INGWOOD FORESTRY SERVICES, INC. Onality, Dependability, and Service

ADDITIONAL TIMBER VOLUME REPORT SOCIAL HILL VOLUME REPORT #1



Email: arkadelphia@kingwoodforestry.com

Website: www.kingwoodforestry.com

Timber Volume Estimates - Rick & Dale Beeson

Stratum: Social Hill

Acres: 12.35

Plots: 13

Cruise Date: 03/21/2018

Cruise Type: Point

Plot Size/BAF: 15.00

Cruiser: JDT

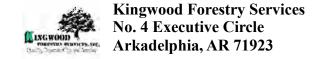
Pine

| | Stratum Total | | | Per Acre | | | | | ge Tree |
|-------------|---------------|-------|----------|----------|-------|-------|----------|------|---------|
| Product | Trees | Tons | Doyle BF | BA | Trees | Tons | Doyle BF | DBH | Height |
| Natural Lob |) | | | | | | | | |
| Sawtimber | 423 | 316 | 37,543 | 36.9 | 34 | 25.6 | 3,039.9 | 13.9 | 32.2 |
| Chip-N-Saw | 495 | 232 | 19,641 | 23.1 | 40 | 18.8 | 1,590.4 | 10.3 | 37.5 |
| Pulpwood | 3,020 | 670 | 0 | 62.3 | 245 | 54.3 | 0.0 | 6.7 | 40.9 |
| Topwood | 0 | 123 | 0 | 0.0 | 0 | 10.0 | 0.0 | 0.0 | 0.0 |
| Group Total | 3,938 | 1,341 | 57,185 | 122.3 | 319 | 108.6 | 4,630.3 | 7.9 | 39.5 |
| | | | | | | | | | |
| Class Total | 3,938 | 1,341 | 57,185 | 122.3 | 319 | 108.6 | 4,630.3 | 7.9 | 39.5 |

Hardwood

| | Stratum Total | | l | | | Per Acre | | Average Tree | |
|---------------|---------------|-------|----------|-------|-------|----------|----------|--------------|--------|
| Product | Trees | Tons | Doyle BF | BA | Trees | Tons | Doyle BF | DBH | Height |
| Misc. Hardy | vood | | | | | | | | |
| Pulpwood | 497 | 102 | 0 | 15.0 | 40 | 8.3 | 0.0 | 7.9 | 22.9 |
| Group Total | 497 | 102 | 0 | 15.0 | 40 | 8.3 | 0.0 | 7.9 | 22.9 |
| | | | | | | | | | |
| Class Total | 497 | 102 | 0 | 15.0 | 40 | 8.3 | 0.0 | 7.9 | 22.9 |
| | | | | | | | | | |
| Stratum Total | 4,435 | 1,444 | 57,185 | 137.3 | 359 | 116.9 | 4,630.3 | 7.9 | 37.7 |

ADDITIONAL TIMBER VOLUME REPORT SOCIAL HILL VOLUME REPORT #2



Email: arkadelphia@kingwoodforestry.com

Website: www.kingwoodforestry.com

Timber Volume Estimates - Rick & Dale Beeson

Stratum: Social Hill Cruise Date: 03/21/2018

Acres: 12.35
Plots: 13.00
Cruise Type: Point
Plot Size/BAF: 15.00

Cruiser: JDT

Pine

| Natural Lob | | | Stratun | ı Total | | | | Per Ac | re | | Average | Tree |
|------------------|------|-------|---------|----------|------------|------|-------|--------|----------|------------|-----------|--------|
| Sawtimber | DBH | Trees | Tons | Doyle BF | Cu. Ft. IB | BA | Trees | Tons | Doyle BF | Cu. Ft. IB | SL CFT/Ft | Height |
| | 12 | 109 | 50 | 4,928 | 1,492 | 6.9 | 9 | 4.0 | 399.0 | 120.8 | 0.53 | 25.8 |
| | 13 | 93 | 58 | 6,037 | 1,740 | 6.9 | 8 | 4.7 | 488.9 | 140.9 | 0.60 | 31.2 |
| | 14 | 80 | 60 | 6,889 | 1,839 | 6.9 | 6 | 4.9 | 557.8 | 148.9 | 0.68 | 33.8 |
| | 15 | 81 | 71 | 8,684 | 2,168 | 8.1 | 7 | 5.7 | 703.2 | 175.6 | 0.77 | 34.8 |
| | 16 | 20 | 23 | 2,958 | 700 | 2.3 | 2 | 1.8 | 239.5 | 56.7 | 0.85 | 40.5 |
| | 17 | 18 | 19 | 2,749 | 589 | 2.3 | 1 | 1.6 | 222.6 | 47.7 | 1.00 | 32.5 |
| | 18 | 8 | 13 | 1,699 | 390 | 1.2 | 1 | 1.0 | 137.6 | 31.6 | 1.00 | 48.5 |
| | 20 | 13 | 23 | 3,599 | 727 | 2.3 | 1 | 1.9 | 291.4 | 58.8 | 1.25 | 44.5 |
| Sawtimber Total | 13.9 | 423 | 316 | 37,543 | 9,645 | 36.9 | 34 | 25.6 | 3,039.9 | 781.0 | 0.71 | 32.2 |
| Chip-N-Saw | DBH | Trees | Tons | Doyle BF | Cu. Ft. IB | BA | Trees | Tons | Doyle BF | Cu. Ft. IB | SL CFT/Ft | Height |
| | 10 | 366 | 160 | 13,462 | 4,527 | 16.2 | 30 | 13.0 | 1,090.1 | 366.6 | 0.34 | 36.5 |
| | 11 | 130 | 71 | 6,179 | 2,037 | 6.9 | 10 | 5.8 | 500.3 | 164.9 | 0.39 | 40.5 |
| Chip-N-Saw Total | 10.3 | 495 | 232 | 19,641 | 6,564 | 23.1 | 40 | 18.8 | 1,590.4 | 531.5 | 0.35 | 37.5 |
| Pulpwood | DBH | Trees | Tons | Doyle BF | Cu. Ft. IB | BA | Trees | Tons | Doyle BF | Cu. Ft. IB | SL CFT/Ft | Heigh |
| | 5 | 627 | 73 | 0 | 1,885 | 6.9 | 51 | 5.9 | 0.0 | 152.7 | 0.00 | 35.1 |
| | 6 | 1,016 | 172 | 0 | 4,609 | 16.2 | 82 | 14.0 | 0.0 | 373.2 | 0.00 | 39.1 |
| | 7 | 427 | 98 | 0 | 2,689 | 9.2 | 35 | 8.0 | 0.0 | 217.7 | 0.00 | 42.2 |
| | 8 | 612 | 190 | 0 | 5,275 | 17.3 | 50 | 15.4 | 0.0 | 427.1 | 0.00 | 45.8 |
| | 9 | 290 | 113 | 0 | 3,167 | 10.4 | 24 | 9.1 | 0.0 | 256.4 | 0.00 | 46.6 |
| | 10 | 26 | 12 | 0 | 339 | 1.2 | 2 | 1.0 | 0.0 | 27.5 | 0.00 | 45.1 |
| | 11 | 22 | 12 | 0 | 339 | 1.2 | 2 | 1.0 | 0.0 | 27.4 | 0.00 | 45.1 |
| | | | | | | | | | | | | |

Wednesday, March 21, 2018

Stratum: Social Hill

Acres: 12.35
Plots: 13.00
Cruiser: JDT

Cruise Date: 03/21/2018 Cruise Type: Point Plot Size/BAF: 15.00

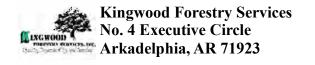
Pine

| Natural Lob | | | Stratum | Total | | | | Per Acr | e | | Average | Tree |
|-------------------|-----|-------|---------|----------|------------|-------|-------|---------|----------|------------|-----------|--------|
| Pulpwood Total | 6.7 | 3,020 | 670 | 0 | 18,303 | 62.3 | 245 | 54.3 | 0.0 | 1,482.0 | 0.00 | 40.9 |
| Topwood | DBH | Trees | Tons | Doyle BF | Cu. Ft. IB | BA | Trees | Tons | Doyle BF | Cu. Ft. IB | SL CFT/Ft | Height |
| Topwood Total | 0.0 | 0 | 123 | 0 | 3,942 | 0.0 | 0 | 10.0 | 0.0 | 319.2 | 0.00 | 0.0 |
| Natural Lob Total | 7.9 | 3,938 | 1,341 | 57,185 | 38,454 | 122.3 | 319 | 108.6 | 4,630.3 | 3,113.7 | 0.50 | 39.5 |
| Pine Total | 7.9 | 3,938 | 1,341 | 57,185 | 38,454 | 122.3 | 319 | 108.6 | 4,630.3 | 3,113.7 | 0.50 | 39.5 |

Hardwood

| Misc. Hardwood | | | Stratum | a Total | | | | Per Ac | re | | Average | e Tree |
|----------------------|-----|-------|---------|----------|------------|-------|-------|--------|----------|------------|-----------|--------|
| Pulpwood | DBH | Trees | Tons | Doyle BF | Cu. Ft. IB | BA | Trees | Tons | Doyle BF | Cu. Ft. IB | SL CFT/Ft | Height |
| | 6 | 290 | 27 | 0 | 812 | 4.6 | 24 | 2.2 | 0.0 | 65.8 | 0.00 | 20.2 |
| | 8 | 41 | 7 | 0 | 212 | 1.2 | 3 | 0.6 | 0.0 | 17.2 | 0.00 | 21.5 |
| | 9 | 32 | 6 | 0 | 193 | 1.2 | 3 | 0.5 | 0.0 | 15.6 | 0.00 | 18.9 |
| | 10 | 52 | 15 | 0 | 457 | 2.3 | 4 | 1.2 | 0.0 | 37.0 | 0.00 | 24.1 |
| | 12 | 73 | 40 | 0 | 1,187 | 4.6 | 6 | 3.2 | 0.0 | 96.1 | 0.00 | 35.9 |
| | 17 | 9 | 6 | 0 | 193 | 1.2 | 1 | 0.5 | 0.0 | 15.6 | 0.00 | 18.9 |
| Pulpwood Total | 7.9 | 497 | 102 | 0 | 3,055 | 15.0 | 40 | 8.3 | 0.0 | 247.3 | 0.00 | 22.9 |
| Misc. Hardwood Total | 7.9 | 497 | 102 | 0 | 3,055 | 15.0 | 40 | 8.3 | 0.0 | 247.3 | 0.00 | 22.9 |
| Hardwood Total | 7.9 | 497 | 102 | 0 | 3,055 | 15.0 | 40 | 8.3 | 0.0 | 247.3 | 0.00 | 22.9 |
| Stratum Total | 7.9 | 4,435 | 1,444 | 57,185 | 41,509 | 137.3 | 359 | 116.9 | 4,630.3 | 3,361.0 | 0.50 | 37.7 |

ADDITIONAL TIMBER VOLUME REPORT SOCIAL HILL VOLUME REPORT #3



Email: arkadelphia@kingwoodforestry.com

Website: www.kingwoodforestry.com

Timber Volume Estimates - Rick & Dale Beeson

Stratum: Social Hill

Acres: 12.35

Plots: 13

Cruise Date: 03/21/2018

Cruise Type: Point

Plot Size/BAF: 15.00

Cruiser: JDT

Pine

| | Stratum Total | | | | | Per Acre | | Average Tree | | |
|-------------|---------------|-------|----------|------------|-------|----------|----------|--------------|--------|--|
| Product | Trees | Tons | Doyle BF | B A | Trees | Tons | Doyle BF | DBH | Height | |
| Sawtimber | 423 | 316 | 37,543 | 36.9 | 34 | 25.6 | 3,039.9 | 13.9 | 32.2 | |
| Chip-N-Saw | 495 | 232 | 19,641 | 23.1 | 40 | 18.8 | 1,590.4 | 10.3 | 37.5 | |
| Pulpwood | 3,020 | 670 | 0 | 62.3 | 245 | 54.3 | 0.0 | 6.7 | 40.9 | |
| Topwood | 0 | 123 | 0 | 0.0 | 0 | 10.0 | 0.0 | 0.0 | 0.0 | |
| Class Total | 3,938 | 1,341 | 57,185 | 122.3 | 319 | 108.6 | 4,630.3 | 7.9 | 39.5 | |

Hardwood

| | Stratum Total | | | | | Per Acre | | Average Tree | | |
|----------------------|---------------|-------|----------|-------|-------|----------|----------|--------------|--------|--|
| Product | Trees | Tons | Doyle BF | BA | Trees | Tons | Doyle BF | DBH | Height | |
| Pulpwood | 497 | 102 | 0 | 15.0 | 40 | 8.3 | 0.0 | 7.9 | 22.9 | |
| Class Total | 497 | 102 | 0 | 15.0 | 40 | 8.3 | 0.0 | 7.9 | 22.9 | |
| | | | | | | | | | | |
| Stratum Total | 4,435 | 1,444 | 57,185 | 137.3 | 359 | 116.9 | 4,630.3 | 7.9 | 37.7 | |

Central Tract Listing #4622 - 80± Acres

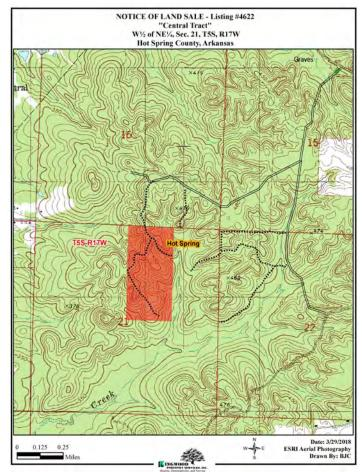
The Central Tract (Listing #4622) is located six (6) miles south of Malvern and is described as W½ of NE¼, Section 21, Township 5 South, Range 17 West, containing 80 acres, more or less, Hot Spring County, Arkansas (see attached maps). Timber primarily consists of thinned pine plantation and regeneration. Access is via woods road from gated Whiskey Trail. Lock on gate opens with combo 5-7-5-7. Terrain is rolling.

Kingwood Forestry conducted an inventory of merchantable timber (one plot/point per acre) in March, 2018. Based on the inventory, estimated tree counts & timber volumes* are as follows:

| Pine Sawtimber: | 686 Trees | 33,456 Board Feet | 309 Tons |
|------------------------|--------------|-------------------|------------|
| Pine Chip n' Saw: | 5,863 Trees | 95,504 Board Feet | 850 Tons |
| Pine Pulpwood: | 14,463 Trees | | 1,440 Tons |
| Pine Topwood: | | | 520 Tons |
| Oak Sawtimber: | 36 Trees | 2,455 Board Feet | 22 Tons |
| Gum & Misc. Sawtimber: | 9 Trees | 1,140 Board Feet | 8 Tons |
| Hardwood Pulpwood: | 901 Trees | | 138 Tons |



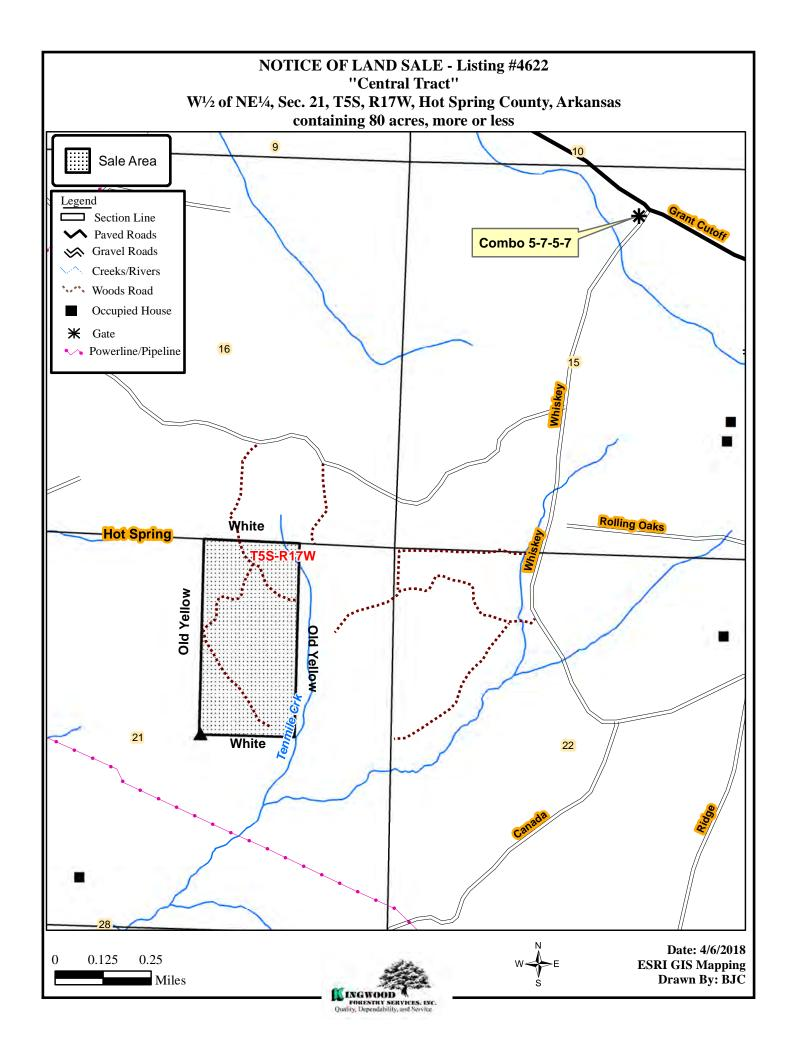




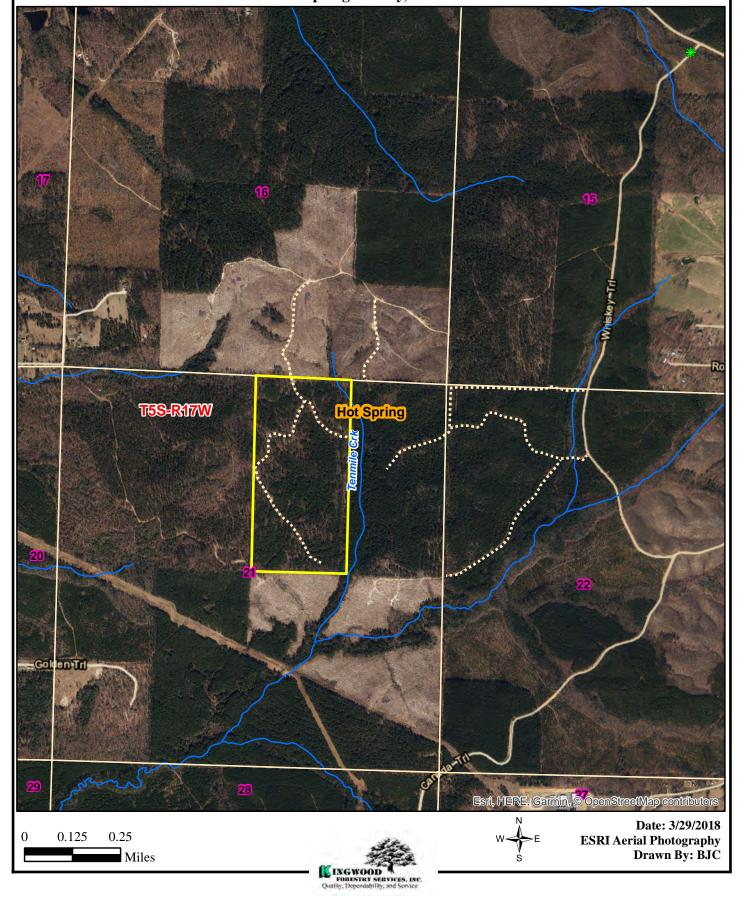
*Due to variations in cruising methods, utilization standards, and scaling practices, tree counts and volume estimates cannot be guaranteed. Volume reports in Tons and Board Feet (tree counts by species, diameter, height) are available on our website at: http://www.kingwoodforestry.com/real-estate.html

Bids may be submitted for any or all tracts. Bid Date: Friday, April 27, 2018 @ 10:00 a.m.

www.kingwoodforestry.com

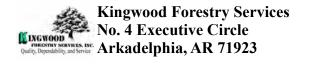


NOTICE OF LAND SALE - Listing #4622 "Central Tract" W½ of NE¼, Sec. 21, T5S, R17W Hot Spring County, Arkansas



NOTICE OF LAND SALE - Listing #4622 "Central Tract" W¹/₂ of NE¹/₄, Sec. 21, T5S, R17W **Hot Spring County, Arkansas** Graves T5S-R17W **Hot Spring** creek Date: 3/29/2018 0.25 0.125 **ESRI** Aerial Photography Drawn By: BJC Miles INGWOOD FORESTRY SERVICES, INC. Onality, Dependability, and Service

ADDITIONAL TIMBER VOLUME REPORT CENTRAL VOLUME REPORT #1



Email: arkadelphia@kingwoodforestry.com

Website: www.kingwoodforestry.com

Timber Volume Estimates - Rick & Dale Beeson

Stratum: Central
Acres: 80
Plots: 78

Cruise Date: 03/22/2018
Cruise Type: Point
Plot Size/BAF: 15.00

Cruiser: BJC

White oak

| | Stratum Total | | | | | Per Acre | | Average Tree | |
|-------------|---------------|------|----------|-----|-------|----------|----------|--------------|--------|
| Product | Trees | Tons | Doyle BF | BA | Trees | Tons | Doyle BF | DBH | Height |
| White Oak | Spp. | | | | | | | | |
| Sawtimber | 18 | 9 | 906 | 0.3 | 0 | 0.1 | 11.3 | 14.5 | 16.5 |
| Group Total | 18 | 9 | 906 | 0.3 | 0 | 0.1 | 11.3 | 14.5 | 16.5 |
| | | | | | | | | | |
| Class Total | 18 | 9 | 906 | 0.3 | 0 | 0.1 | 11.3 | 14.5 | 16.5 |

Red oak

| | Stratum Total | | | | | Per Acre | | Average Tree | | |
|-------------|---------------|------|----------|-----|-------|----------|----------|--------------|--------|--|
| Product | Trees | Tons | Doyle BF | BA | Trees | Tons | Doyle BF | DBH | Height | |
| Red Oak Sp | p. | | | | | | | | | |
| Sawtimber | 18 | 13 | 1,549 | 0.3 | 0 | 0.2 | 19.4 | 16.1 | 20.8 | |
| Group Total | 18 | 13 | 1,549 | 0.3 | 0 | 0.2 | 19.4 | 16.1 | 20.8 | |
| | | | | | | | | | | |
| Class Total | 18 | 13 | 1,549 | 0.3 | 0 | 0.2 | 19.4 | 16.1 | 20.8 | |

Pine

| | | Stratum Tota | l | | | Per Acre | | Avera | ge Tree |
|-------------|--------|--------------|----------|------|-------|----------|----------|-------|---------|
| Product | Trees | Tons | Doyle BF | BA | Trees | Tons | Doyle BF | DBH | Height |
| Natural Lob |) | | | | | | | | |
| Sawtimber | 101 | 80 | 10,850 | 1.6 | 1 | 1.0 | 135.6 | 15.1 | 29.4 |
| Chip-N-Saw | 85 | 23 | 1,891 | 0.6 | 1 | 0.3 | 23.6 | 10.0 | 21.8 |
| Topwood | 0 | 37 | 0 | 0.0 | 0 | 0.5 | 0.0 | 0.0 | 0.0 |
| Group Total | 185 | 140 | 12,741 | 2.2 | 2 | 1.8 | 159.3 | 12.8 | 25.9 |
| Planted Lob |) | | | | | | | | |
| Sawtimber | 585 | 229 | 22,606 | 6.4 | 7 | 2.9 | 282.6 | 12.6 | 23.3 |
| Chip-N-Saw | 5,779 | 826 | 93,613 | 29.9 | 72 | 10.3 | 1,170.2 | 8.7 | 16.6 |
| Pulpwood | 14,463 | 1,440 | 0 | 39.2 | 181 | 18.0 | 0.0 | 6.2 | 28.0 |
| Topwood | 0 | 483 | 0 | 0.0 | 0 | 6.0 | 0.0 | 0.0 | 0.0 |
| Group Total | 20,827 | 2,978 | 116,220 | 75.6 | 260 | 37.2 | 1,452.7 | 7.1 | 24.7 |
| | | | | | | | | | |
| Class Total | 21,012 | 3,118 | 128,960 | 77.8 | 263 | 39.0 | 1,612.0 | 7.1 | 24.7 |

Hardwood

| | | Stratum Tota | l | | | Per Acre | | Avera | ge Tree |
|---------|-------|--------------|----------|------|-------|----------|----------|-------|---------|
| Product | Trees | Tons | Doyle BF | BA 7 | Trees | Tons | Doyle BF | DBH | Height |

Thursday, March 22, 2018 Page 1 of 2

Stratum: Central

Acres: 80

Plots: 78

Cruise Date: 03/22/2018

Cruise Type: Point

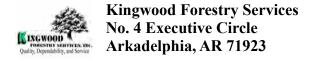
Plot Size/BAF: 15.00

Cruiser: BJC

Hardwood

| | | Stratum Tota | l | | | Per Acre | | Avera | ge Tree |
|---------------|--------|--------------|----------|------|-------|----------|----------|-------|---------|
| Product | Trees | Tons | Doyle BF | BA | Trees | Tons | Doyle BF | DBH | Height |
| Misc. Hardw | vood | | | | | | | | |
| Sawtimber | 9 | 8 | 1,140 | 0.2 | 0 | 0.1 | 14.3 | 18.0 | 24.5 |
| Pulpwood | 901 | 138 | 0 | 3.6 | 11 | 1.7 | 0.0 | 7.5 | 22.0 |
| Group Total | 909 | 146 | 1,140 | 3.8 | 11 | 1.8 | 14.3 | 7.6 | 22.0 |
| | | | | | | | | | |
| Class Total | 909 | 146 | 1,140 | 3.8 | 11 | 1.8 | 14.3 | 7.6 | 22.0 |
| | | | | | | | | | |
| Stratum Total | 21,957 | 3,286 | 132,555 | 82.1 | 274 | 41.1 | 1,656.9 | 7.1 | 24.6 |

ADDITIONAL TIMBER VOLUME REPORT CENTRAL VOLUME REPORT #2



Email: arkadelphia@kingwoodforestry.com

Website: www.kingwoodforestry.com

Timber Volume Estimates - Rick & Dale Beeson

Stratum: Central Cruise Date: 03/22/2018

Acres: 80

Plots: 78.00

Cruise Type: Point
Plot Size/BAF: 15.00

Cruiser: BJC

White oak

| White Oak Spp. | | | Stratun | ı Total | | | | Per Ac | re | | Average | Tree |
|---------------------|---------|-------|---------|----------|------------|------------|-------|--------|----------|------------|-----------|--------|
| Sawtimber | DBH | Trees | Tons | Doyle BF | Cu. Ft. IB | B A | Trees | Tons | Doyle BF | Cu. Ft. IB | SL CFT/Ft | Height |
| | 14 | 10 | 4 | 435 | 115 | 0.1 | 0 | 0.1 | 5.4 | 1.4 | 0.73 | 16.5 |
| | 15 | 8 | 4 | 470 | 115 | 0.1 | 0 | 0.1 | 5.9 | 1.4 | 0.83 | 16.5 |
| Sawtimber Total | 14.5 | 18 | 9 | 906 | 230 | 0.3 | 0 | 0.1 | 11.3 | 2.9 | 0.78 | 16.5 |
| White Oak Spp. Tota | al 14.5 | 18 | 9 | 906 | 230 | 0.3 | 0 | 0.1 | 11.3 | 2.9 | 0.78 | 16.5 |
| White oak Total | 14.5 | 18 | 9 | 906 | 230 | 0.3 | 0 | 0.1 | 11.3 | 2.9 | 0.78 | 16.5 |

Red oak

| Red Oak Spp. | | | Stratum | Total | | | | Per Ac | re | | Average | Tree |
|--------------------|------|-------|---------|----------|------------|-----|-------|--------|----------|------------|-----------|--------|
| Sawtimber | DBH | Trees | Tons | Doyle BF | Cu. Ft. IB | BA | Trees | Tons | Doyle BF | Cu. Ft. IB | SL CFT/Ft | Height |
| | 15 | 8 | 4 | 470 | 115 | 0.1 | 0 | 0.1 | 5.9 | 1.4 | 0.83 | 16.5 |
| | 17 | 10 | 9 | 1,078 | 231 | 0.2 | 0 | 0.1 | 13.5 | 2.9 | 0.97 | 24.5 |
| Sawtimber Total | 16.1 | 18 | 13 | 1,549 | 346 | 0.3 | 0 | 0.2 | 19.4 | 4.3 | 0.92 | 20.8 |
| Red Oak Spp. Total | 16.1 | 18 | 13 | 1,549 | 346 | 0.3 | 0 | 0.2 | 19.4 | 4.3 | 0.92 | 20.8 |
| Red oak Total | 16.1 | 18 | 13 | 1,549 | 346 | 0.3 | 0 | 0.2 | 19.4 | 4.3 | 0.92 | 20.8 |

Pine

Natural Lob Stratum Total Per Acre Average Tree

Thursday, March 22, 2018 Page 1 of 4

Stratum: Central
Acres: 80

Cruise Date: 03/22/2018
Cruise Type: Point

Plots: 78.00 Plot Size/BAF: 15.00

Cruiser: BJC

Pine

| Natural Lob | | | Stratum | ı Total | | | | Per Ac | re | | Average | Tree |
|-------------------|--------|-------|---------|----------|------------|------|-------|--------|------------|------------|-----------|--------|
| Sawtimber | DBH | Trees | Tons | Doyle BF | Cu. Ft. IB | BA | Trees | Tons | Doyle BF | Cu. Ft. IB | SL CFT/Ft | Height |
| | 12 | 20 | 9 | 882 | 245 | 0.2 | 0 | 0.1 | 11.0 | 3.1 | 0.51 | 24.5 |
| | 13 | 17 | 6 | 707 | 174 | 0.2 | 0 | 0.1 | 8.8 | 2.2 | 0.63 | 16.5 |
| | 15 | 21 | 21 | 2,449 | 606 | 0.3 | 0 | 0.3 | 30.6 | 7.6 | 0.66 | 43.7 |
| | 16 | 29 | 22 | 3,264 | 655 | 0.5 | 0 | 0.3 | 40.8 | 8.2 | 0.91 | 24.5 |
| | 20 | 14 | 22 | 3,547 | 665 | 0.4 | 0 | 0.3 | 44.3 | 8.3 | 1.16 | 40.5 |
| Sawtimber Total | 15.1 | 101 | 80 | 10,850 | 2,345 | 1.6 | 1 | 1.0 | 135.6 | 29.3 | 0.79 | 29.4 |
| Chip-N-Saw | DBH | Trees | Tons | Doyle BF | Cu. Ft. IB | BA | Trees | Tons | Doyle BF | Cu. Ft. IB | SL CFT/Ft | Height |
| | 10 | 85 | 23 | 1,891 | 658 | 0.6 | 1 | 0.3 | 23.6 | 8.2 | 0.36 | 21.8 |
| Chip-N-Saw Total | 10.0 | 85 | 23 | 1,891 | 658 | 0.6 | 1 | 0.3 | 23.6 | 8.2 | 0.36 | 21.8 |
| Topwood | DBH | Trees | Tons | Doyle BF | Cu. Ft. IB | BA | Trees | Tons | Doyle BF | Cu. Ft. IB | SL CFT/Ft | Height |
| Topwood Total | 0.0 | 0 | 37 | 0 | 1,172 | 0.0 | 0 | 0.5 | 0.0 | 14.6 | 0.00 | 0.0 |
| Natural Lob Total | 12.8 | 185 | 140 | 12,741 | 4,175 | 2.2 | 2 | 1.8 | 159.3 | 52.2 | 0.62 | 25.9 |
| Planted Lob | | | Stratum | ı Total | | | | Per Ac | re | | Average | Tree |
| Sawtimber | DBH | Trees | Tons | Doyle BF | Cu. Ft. IB | BA | Trees | Tons | Doyle BF | Cu. Ft. IB | SL CFT/Ft | Height |
| | 12 | 359 | 124 | 11,109 | 3,730 | 3.5 | 4 | 1.5 | 138.9 | 46.6 | 0.45 | 23.0 |
| | 13 | 122 | 49 | 4,838 | 1,498 | 1.4 | 2 | 0.6 | 60.5 | 18.7 | 0.54 | 22.7 |
| | 14 | 72 | 34 | 3,793 | 1,034 | 1.0 | 1 | 0.4 | 47.4 | 12.9 | 0.63 | 22.9 |
| | 15 | 21 | 12 | 1,546 | 374 | 0.3 | 0 | 0.2 | 19.3 | 4.7 | 0.73 | 24.5 |
| | 16 | 11 | 10 | 1,320 | 325 | 0.2 | 0 | 0.1 | 16.5 | 4.1 | 0.73 | 40.5 |
| Sawtimber Total | 12.6 | 585 | 229 | 22,606 | 6,961 | 6.4 | 7 | 2.9 | 282.6 | 87.0 | 0.51 | 23.3 |
| Chip-N-Saw | DBH | Trees | Tons | Doyle BF | Cu. Ft. IB | BA | Trees | Tons | Doyle BF | Cu. Ft. IB | SL CFT/Ft | Height |
| | 8 | 3,070 | 328 | 43,956 | 9,406 | 13.4 | 38 | 4.1 | 549.5 | 117.6 | 0.21 | 14.8 |
| | 9 | 1,880 | 307 | 33,988 | 8,950 | 10.4 | 24 | 3.8 | 424.8 | 111.9 | 0.26 | 18.6 |
| | 10 | 470 | 97 | 8,507 | 2,864 | 3.2 | 6 | 1.2 | 106.3 | 35.8 | 0.32 | 18.9 |
| Thursday Manch 2 | 2 2010 | | | | | | | D | 190 2 of 1 | | | |

Thursday, March 22, 2018

Page 2 of 4

Stratum: Central
Acres: 80

Cruise Date: 03/22/2018
Cruise Type: Point

Plots: 78.00 Plot Size/BAF: 15.00

Cruiser: BJC

Pine

| Planted Lob | | | Stratum | a Total | | | | Per Ac | re | | Average | Tree |
|-------------------|-----|--------|---------|----------|------------|------|-------|--------|----------|------------|-----------|--------|
| Chip-N-Saw | DBH | Trees | Tons | Doyle BF | Cu. Ft. IB | BA | Trees | Tons | Doyle BF | Cu. Ft. IB | SL CFT/Ft | Height |
| | 11 | 357 | 94 | 7,162 | 2,788 | 2.9 | 4 | 1.2 | 89.5 | 34.9 | 0.39 | 19.8 |
| Chip-N-Saw Total | 8.7 | 5,779 | 826 | 93,613 | 24,008 | 29.9 | 72 | 10.3 | 1,170.2 | 300.1 | 0.25 | 16.6 |
| Pulpwood | DBH | Trees | Tons | Doyle BF | Cu. Ft. IB | BA | Trees | Tons | Doyle BF | Cu. Ft. IB | SL CFT/Ft | Height |
| | 5 | 4,363 | 249 | 0 | 6,831 | 7.4 | 55 | 3.1 | 0.0 | 85.4 | | 23.3 |
| | 6 | 5,302 | 460 | 0 | 12,970 | 13.0 | 66 | 5.8 | 0.0 | 162.1 | 0.00 | 27.1 |
| | 7 | 4,145 | 537 | 0 | 15,489 | 13.8 | 52 | 6.7 | 0.0 | 193.6 | | 32.5 |
| | 10 | 442 | 114 | 0 | 3,437 | 3.0 | 6 | 1.4 | 0.0 | 43.0 | | 36.5 |
| | 11 | 148 | 51 | 0 | 1,552 | 1.2 | 2 | 0.6 | 0.0 | 19.4 | | 40.8 |
| | 12 | 33 | 13 | 0 | 397 | 0.3 | 0 | 0.2 | 0.0 | 5.0 | 0.00 | 39.9 |
| | 13 | 17 | 8 | 0 | 245 | 0.2 | 0 | 0.1 | 0.0 | 3.1 | 0.00 | 42.5 |
| | 14 | 14 | 9 | 0 | 276 | 0.2 | 0 | 0.1 | 0.0 | 3.4 | 0.00 | 47.8 |
| Pulpwood Total | 6.2 | 14,463 | 1,440 | 0 | 41,197 | 39.2 | 181 | 18.0 | 0.0 | 515.0 | 0.00 | 28.0 |
| Topwood | DBH | Trees | Tons | Doyle BF | Cu. Ft. IB | BA | Trees | Tons | Doyle BF | Cu. Ft. IB | SL CFT/Ft | Height |
| Topwood Total | 0.0 | 0 | 483 | 0 | 16,191 | 0.0 | 0 | 6.0 | 0.0 | 202.4 | 0.00 | 0.0 |
| Planted Lob Total | 7.1 | 20,827 | 2,978 | 116,220 | 88,356 | 75.6 | 260 | 37.2 | 1,452.7 | 1,104.5 | 0.28 | 24.7 |
| Pine Total | 7.1 | 21,012 | 3,118 | 128,960 | 92,531 | 77.8 | 263 | 39.0 | 1,612.0 | 1,156.6 | 0.30 | 24.7 |

Hardwood

| Misc. Hardwoo | od | | Stratun | ı Total | | | | Per Ac | re | | Average | Tree |
|-----------------|------|-------|---------|----------|------------|-----|-------|--------|----------|------------|-----------|--------|
| Sawtimber | DBH | Trees | Tons | Doyle BF | Cu. Ft. IB | BA | Trees | Tons | Doyle BF | Cu. Ft. IB | SL CFT/Ft | Height |
| | 18 | 9 | 8 | 1,140 | 232 | 0.2 | 0 | 0.1 | 14.3 | 2.9 | 1.09 | 24.5 |
| Sawtimber Total | 18.0 | 9 | 8 | 1,140 | 232 | 0.2 | 0 | 0.1 | 14.3 | 2.9 | 1.09 | 24.5 |

Stratum: Central
Acres: 80

Cruise Date: 03/22/2018
Cruise Type: Point

Plots: 78.00

Plot Size/BAF: 15.00

Cruiser: BJC

Hardwood

| Misc. Hardwood | | | Stratun | ı Total | | | | Per Ac | re | | Average | Tree |
|----------------------|-----|--------|---------|----------|------------|------|-------|--------|----------|------------|-----------|--------|
| Pulpwood | DBH | Trees | Tons | Doyle BF | Cu. Ft. IB | BA | Trees | Tons | Doyle BF | Cu. Ft. IB | SL CFT/Ft | Height |
| | 6 | 340 | 28 | 0 | 834 | 0.8 | 4 | 0.3 | 0.0 | 10.4 | 0.00 | 18.9 |
| | 7 | 58 | 9 | 0 | 263 | 0.2 | 1 | 0.1 | 0.0 | 3.3 | 0.00 | 29.4 |
| | 8 | 382 | 63 | 0 | 1,869 | 1.7 | 5 | 0.8 | 0.0 | 23.4 | 0.00 | 22.5 |
| | 9 | 35 | 6 | 0 | 192 | 0.2 | 0 | 0.1 | 0.0 | 2.4 | 0.00 | 18.9 |
| | 10 | 28 | 8 | 0 | 230 | 0.2 | 0 | 0.1 | 0.0 | 2.9 | 0.00 | 24.1 |
| | 11 | 39 | 14 | 0 | 418 | 0.3 | 0 | 0.2 | 0.0 | 5.2 | 0.00 | 27.3 |
| | 12 | 20 | 10 | 0 | 298 | 0.2 | 0 | 0.1 | 0.0 | 3.7 | 0.00 | 34.6 |
| Pulpwood Total | 7.5 | 901 | 138 | 0 | 4,105 | 3.6 | 11 | 1.7 | 0.0 | 51.3 | 0.00 | 22.0 |
| Misc. Hardwood Total | 7.6 | 909 | 146 | 1,140 | 4,337 | 3.8 | 11 | 1.8 | 14.3 | 54.2 | 1.09 | 22.0 |
| Hardwood Total | 7.6 | 909 | 146 | 1,140 | 4,337 | 3.8 | 11 | 1.8 | 14.3 | 54.2 | 1.09 | 22.0 |
| Stratum Total | 7.1 | 21,957 | 3,286 | 132,555 | 97,445 | 82.1 | 274 | 41.1 | 1,656.9 | 1,218.1 | 0.30 | 24.6 |

Thursday, March 22, 2018 Page 4 of 4

ADDITIONAL TIMBER VOLUME REPORT CENTRAL VOLUME REPORT #3



Email: arkadelphia@kingwoodforestry.com

Website: www.kingwoodforestry.com

Timber Volume Estimates - Rick & Dale Beeson

Stratum: Central
Acres: 80
Plots: 78

Cruise Date: 03/22/2018
Cruise Type: Point
Plot Size/BAF: 15.00

Cruiser: BJC

White oak

| | | Stratum Tota | l | | | Per Acre | | Avera | ge Tree |
|-------------|-------|--------------|----------|------------|-------|----------|----------|-------|---------|
| Product | Trees | Tons | Doyle BF | B A | Trees | Tons | Doyle BF | DBH | Height |
| Sawtimber | 18 | 9 | 906 | 0.3 | 0 | 0.1 | 11.3 | 14.5 | 16.5 |
| Class Total | 18 | 9 | 906 | 0.3 | 0 | 0.1 | 11.3 | 14.5 | 16.5 |

Red oak

| | | Stratum Tota | l | | | Per Acre | | Avera | ge Tree |
|-------------|-------|--------------|----------|-----|-------|----------|----------|-------|---------|
| Product | Trees | Tons | Doyle BF | BA | Trees | Tons | Doyle BF | DBH | Height |
| Sawtimber | 18 | 13 | 1,549 | 0.3 | 0 | 0.2 | 19.4 | 16.1 | 20.8 |
| Class Total | 18 | 13 | 1,549 | 0.3 | 0 | 0.2 | 19.4 | 16.1 | 20.8 |

Pine

| | | Stratum Tota | l | | | Per Acre | | Avera | ge Tree |
|-------------|--------|--------------|----------|------|-------|----------|----------|-------|---------|
| Product | Trees | Tons | Doyle BF | BA | Trees | Tons | Doyle BF | DBH | Height |
| Sawtimber | 686 | 309 | 33,456 | 8.0 | 9 | 3.9 | 418.2 | 13.0 | 24.2 |
| Chip-N-Saw | 5,863 | 850 | 95,504 | 30.5 | 73 | 10.6 | 1,193.8 | 8.7 | 16.7 |
| Pulpwood | 14,463 | 1,440 | 0 | 39.2 | 181 | 18.0 | 0.0 | 6.2 | 28.0 |
| Topwood | 0 | 520 | 0 | 0.0 | 0 | 6.5 | 0.0 | 0.0 | 0.0 |
| Class Total | 21,012 | 3,118 | 128,960 | 77.8 | 263 | 39.0 | 1,612.0 | 7.1 | 24.7 |

Hardwood

| | | Stratum Tota | l | | | Per Acre | | Avera | ge Tree |
|--------------|--------|--------------|----------|------|-------|----------|----------|-------|---------|
| Product | Trees | Tons | Doyle BF | BA | Trees | Tons | Doyle BF | DBH | Height |
| Sawtimber | 9 | 8 | 1,140 | 0.2 | 0 | 0.1 | 14.3 | 18.0 | 24.5 |
| Pulpwood | 901 | 138 | 0 | 3.6 | 11 | 1.7 | 0.0 | 7.5 | 22.0 |
| Class Total | 909 | 146 | 1,140 | 3.8 | 11 | 1.8 | 14.3 | 7.6 | 22.0 |
| | | | | | | | • | | |
| StratumTotal | 21,957 | 3,286 | 132,555 | 82.1 | 274 | 41.1 | 1,656.9 | 7.1 | 24.6 |

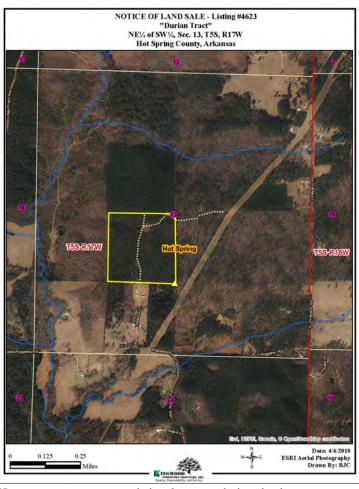
Thursday, March 22, 2018 Page 1 of 1

Durian Tract Listing #4623 - 40± Acres

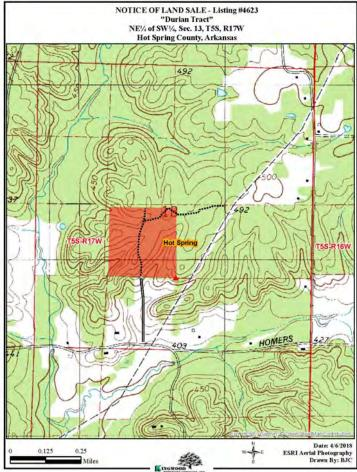
The Durian Tract (Listing #4623) is located five (5) miles southeast of Malvern and is described as NE½ of SW½, Section 13, Township 5 South, Range 17 West, containing 40 acres, more or less, Hot Spring County, Arkansas (see attached maps). Timber consists of ± 1994 plantation that has been thinned once. Access is from the south via Tobacco Road. Terrain is gently rolling.

Kingwood Forestry conducted an inventory of merchantable timber (one plot/point per acre) in March, 2018. Based on the inventory, estimated tree counts & timber volumes* are as follows:

| Pine Sawtimber: | 1,466 Trees | 55,358 Board Feet | 610 Tons |
|-------------------|-------------|-------------------|------------|
| Pine Chip n' Saw: | 777 Trees | 14,622 Board Feet | 205 Tons |
| Pine Pulpwood: | 5,664 Trees | | 1,486 Tons |
| Pine Topwood: | | | 397 Tons |



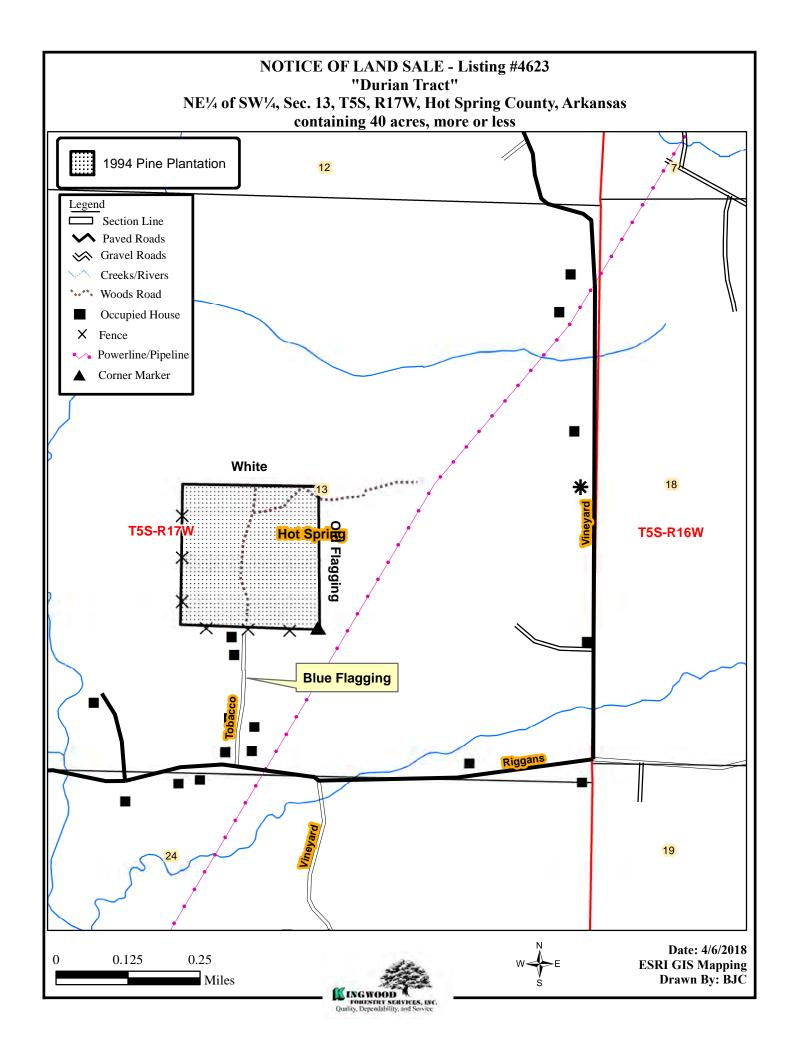




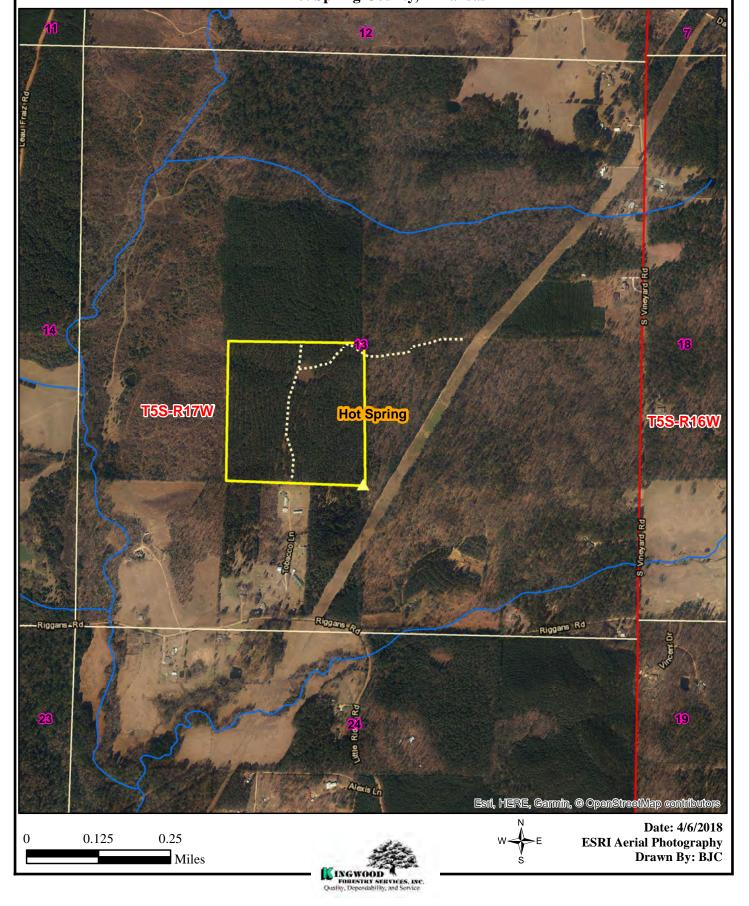
*Due to variations in cruising methods, utilization standards, and scaling practices, tree counts and volume estimates cannot be guaranteed. Volume reports in Tons and Board Feet (tree counts by species, diameter, height) are available on our website at: http://www.kingwoodforestry.com/real-estate.html

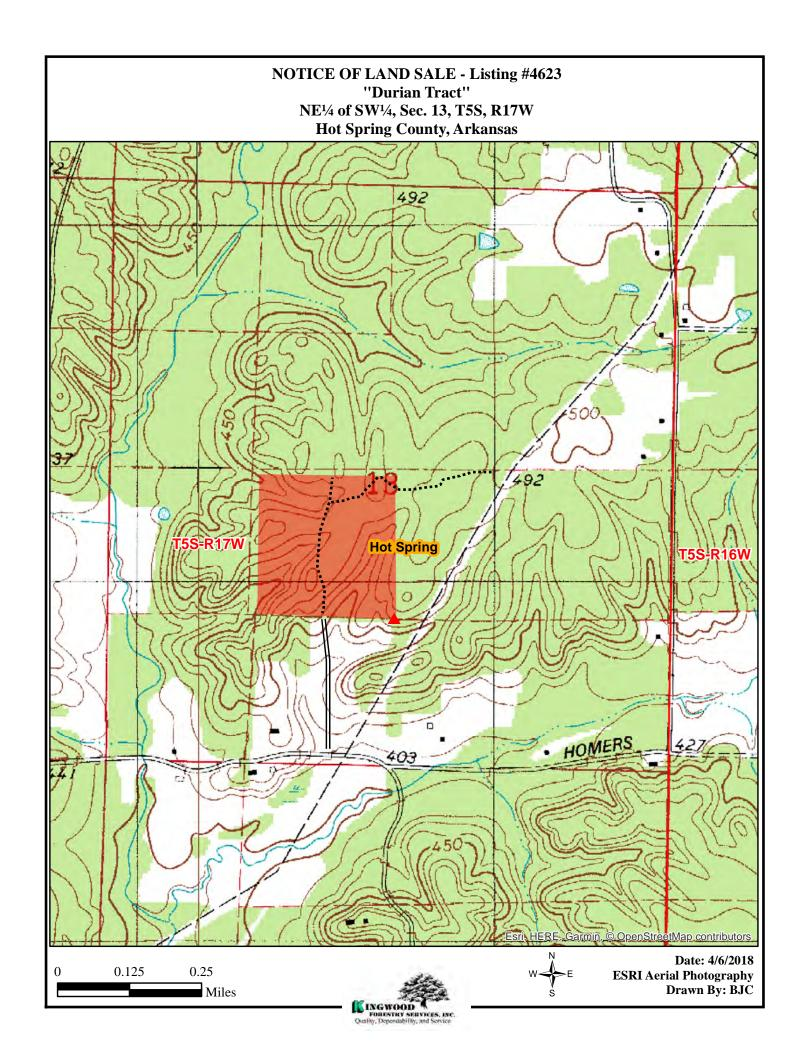
Bids may be submitted for any or all tracts. Bid Date: Friday, April 27, 2018 @ 10:00 a.m.

www.kingwoodforestry.com

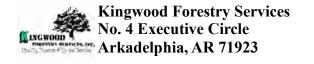


NOTICE OF LAND SALE - Listing #4623 "Durian Tract" NE¼ of SW¼, Sec. 13, T5S, R17W Hot Spring County, Arkansas





ADDITIONAL TIMBER VOLUME REPORT DURIAN VOLUME REPORT #1



Email: arkadelphia@kingwoodforestry.com

Website: www.kingwoodforestry.com

Timber Volume Estimates - Rick & Dale Beeson

Stratum: Durian 40
Acres: 40
Plots: 20

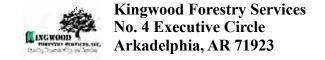
Cruise Date: 03/21/2018
Cruise Type: Point
Plot Size/BAF: 15.00

Cruiser: BJC

Pine

| | Stratum Total | | | Average Tree | | | | |
|-------|-------------------------------------|---|---|---|---|--|---|---|
| Trees | Tons | Doyle BF | BA | Trees | Tons | Doyle BF | DBH | Height |
| 1 | | | | | | | | |
| 1,466 | 610 | 55,358 | 31.0 | 37 | 15.3 | 1,384.0 | 12.4 | 23.4 |
| 777 | 205 | 14,622 | 11.3 | 19 | 5.1 | 365.6 | 10.3 | 20.1 |
| 5,664 | 1,486 | 0 | 54.0 | 142 | 37.2 | 0.0 | 8.2 | 40.7 |
| 0 | 397 | 0 | 0.0 | 0 | 9.9 | 0.0 | 0.0 | 0.0 |
| 7,907 | 2,698 | 69,981 | 96.3 | 198 | 67.5 | 1,749.5 | 9.2 | 35.5 |
| | | _ | | | | | | |
| 7,907 | 2,698 | 69,981 | 96.3 | 198 | 67.5 | 1,749.5 | 9.2 | 35.5 |
| 7 907 | 2 698 | 69 981 | 96.3 | 198 | 67.5 | 1 749 5 | 9.2 | 35.5 |
| | 1,466 777 5,664 0 7,907 | 1,466 610 777 205 5,664 1,486 0 397 7,907 2,698 7,907 2,698 | Trees Tons Doyle BF 1,466 610 55,358 777 205 14,622 5,664 1,486 0 0 397 0 7,907 2,698 69,981 7,907 2,698 69,981 | Trees Tons Doyle BF BA 1,466 610 55,358 31.0 777 205 14,622 11.3 5,664 1,486 0 54.0 0 397 0 0.0 7,907 2,698 69,981 96.3 7,907 2,698 69,981 96.3 | Trees Tons Doyle BF BA Trees 1,466 610 55,358 31.0 37 777 205 14,622 11.3 19 5,664 1,486 0 54.0 142 0 397 0 0.0 0 7,907 2,698 69,981 96.3 198 7,907 2,698 69,981 96.3 198 | Trees Tons Doyle BF BA Trees Tons 1,466 610 55,358 31.0 37 15.3 777 205 14,622 11.3 19 5.1 5,664 1,486 0 54.0 142 37.2 0 397 0 0.0 0 9.9 7,907 2,698 69,981 96.3 198 67.5 7,907 2,698 69,981 96.3 198 67.5 | Trees Tons Doyle BF BA Trees Tons Doyle BF 1,466 610 55,358 31.0 37 15.3 1,384.0 777 205 14,622 11.3 19 5.1 365.6 5,664 1,486 0 54.0 142 37.2 0.0 0 397 0 0.0 0 9.9 0.0 7,907 2,698 69,981 96.3 198 67.5 1,749.5 7,907 2,698 69,981 96.3 198 67.5 1,749.5 | Trees Tons Doyle BF BA Trees Tons Doyle BF DBH 1,466 610 55,358 31.0 37 15.3 1,384.0 12.4 777 205 14,622 11.3 19 5.1 365.6 10.3 5,664 1,486 0 54.0 142 37.2 0.0 8.2 0 397 0 0.0 0 9.9 0.0 0.0 7,907 2,698 69,981 96.3 198 67.5 1,749.5 9.2 7,907 2,698 69,981 96.3 198 67.5 1,749.5 9.2 |

ADDITIONAL TIMBER VOLUME REPORT DURIAN VOLUME REPORT #2



Email: arkadelphia@kingwoodforestry.com

Website: www.kingwoodforestry.com

Timber Volume Estimates - Rick & Dale Beeson

Stratum: Durian 40 Cruise Date: 03/21/2018

Acres: 40
Plots: 20.00
Cruise Type: Point
Plot Size/BAF: 15.00

Cruiser: BJC

Pine

| Planted Lob | | | Stratum | a Total | | | | Per Ac | re | | Average | Tree |
|------------------|-----------------------------------|---|---|---------------------------------|--|---|--|---|---|---|--|--|
| Sawtimber | DBH | Trees | Tons | Doyle BF | Cu. Ft. IB | BA | Trees | Tons | Doyle BF | Cu. Ft. IB | SL CFT/Ft | Height |
| | 12 | 1,044 | 386 | 33,012 | 11,532 | 20.5 | 26 | 9.6 | 825.3 | 288.3 | 0.50 | 22.0 |
| | 13 | 228 | 105 | 9,921 | 3,166 | 5.3 | 6 | 2.6 | 248.0 | 79.1 | 0.58 | 24.1 |
| | 14 | 178 | 112 | 11,484 | 3,447 | 4.8 | 4 | 2.8 | 287.1 | 86.2 | 0.62 | 31.2 |
| | 15 | 16 | 8 | 941 | 234 | 0.5 | 0 | 0.2 | 23.5 | 5.9 | 0.87 | 16.5 |
| Sawtimber Total | 12.4 | 1,466 | 610 | 55,358 | 18,379 | 31.0 | 37 | 15.3 | 1,384.0 | 459.5 | 0.54 | 23.4 |
| Chip-N-Saw | DBH | Trees | Tons | Doyle BF | Cu. Ft. IB | BA | Trees | Tons | Doyle BF | Cu. Ft. IB | SL CFT/Ft | Height |
| | 10 | 550 | 131 | 8,941 | 3,808 | 7.5 | 14 | 3.3 | 223.5 | 95.2 | 0.37 | 18.9 |
| | 11 | 227 | 74 | 5,681 | 2,199 | 3.8 | 6 | 1.9 | 142.0 | 55.0 | 0.42 | 22.9 |
| Chip-N-Saw Total | 10.3 | 777 | 205 | 14,622 | 6,007 | 11.3 | 19 | 5.1 | 365.6 | 150.2 | 0.39 | 20.1 |
| D 1 1 | DDII | | - | | | | | | | | | |
| Pulpwood | DBH | Trees | Tons | Doyle BF | Cu. Ft. IB | B A | Trees | Tons | Doyle BF | Cu. Ft. IB | SL CFT/Ft | Height |
| Pulpwood | DBH 5 | 440 | <i>Tons</i> 33 | Doyle BF | <i>Cu. Ft. IB</i> 898 | BA | Trees 11 | <i>Tons</i> 0.8 | Doyle BF 0.0 | Cu. Ft. IB 22.4 | 0.00 | Height 26.8 |
| Pulpwood | | | | • | | | 11 19 | | • | | | |
| Pulpwood | 5 | 440 | 33 | 0 | 898 | 1.5 | 11 19 22 | 0.8 | 0.0 | 22.4 | 0.00 | 26.8 |
| Pulpwood | 5 | 440 764 | 33 87 154 245 | 0 | 898 2,441 | 1.5 3.8 | 11 19 22 26 | 0.8 2.2 3.8 6.1 | 0.0 0.0 | 22.4 61.0 | 0.00 | 26.8 31.5 36.9 39.9 |
| Pulpwood | 5 6 7 8 9 | 440 764 898 1,060 1,064 | 33 87 154 245 346 | 0 0 0 0 | 898 2,441 4,384 7,122 10,220 | 1.5 3.8 6.0 9.3 11.8 | 11 19 22 26 27 | 0.8 2.2 3.8 6.1 8.7 | 0.0 0.0 0.0 0.0 0.0 | 22.4 61.0 109.6 178.0 255.5 | 0.00 0.00 0.00 | 26.8 31.5 36.9 39.9 46.9 |
| Pulpwood | 5 6 7 8 9 | 440 764 898 1,060 1,064 862 | 33 87 154 245 346 330 | 0 0 0 0 0 | 898 2,441 4,384 7,122 10,220 9,896 | 1.5 3.8 6.0 9.3 11.8 11.8 | 11 19 22 26 27 22 | 0.8 2.2 3.8 6.1 8.7 8.3 | 0.0 0.0 0.0 0.0 | 22.4 61.0 109.6 178.0 255.5 247.4 | 0.00 0.00 0.00 0.00 0.00 0.00 | 26.8 31.5 36.9 39.9 46.9 47.0 |
| Pulpwood | 5 6 7 8 9 10 | 440 764 898 1,060 1,064 862 455 | 33 87 154 245 346 | 0 0 0 0 | 898 2,441 4,384 7,122 10,220 9,896 6,673 | 1.5 3.8 6.0 9.3 11.8 11.8 7.5 | 11 19 22 26 27 22 11 | 0.8 2.2 3.8 6.1 8.7 | 0.0 0.0 0.0 0.0 0.0 | 22.4 61.0 109.6 178.0 255.5 | 0.00 0.00 0.00 0.00 0.00 | 26.8 31.5 36.9 39.9 46.9 47.0 50.5 |
| Pulpwood | 5 6 7 8 9 10 11 | 440 764 898 1,060 1,064 862 455 | 33 87 154 245 346 330 | 0 0 0 0 0 0 0 | 898 2,441 4,384 7,122 10,220 9,896 6,673 1,489 | 1.5 3.8 6.0 9.3 11.8 11.8 7.5 | 11 19 22 26 27 22 | 0.8 2.2 3.8 6.1 8.7 8.3 5.5 | 0.0 0.0 0.0 0.0 0.0 0.0 0.0 | 22.4 61.0 109.6 178.0 255.5 247.4 | 0.00 0.00 0.00 0.00 0.00 0.00 | 26.8 31.5 36.9 39.9 46.9 47.0 50.5 48.9 |
| Pulpwood | 5 6 7 8 9 10 | 440 764 898 1,060 1,064 862 455 | 33 87 154 245 346 330 220 | 0 0 0 0 0 0 | 898 2,441 4,384 7,122 10,220 9,896 6,673 1,489 | 1.5 3.8 6.0 9.3 11.8 11.8 7.5 | 11 19 22 26 27 22 11 | 0.8 2.2 3.8 6.1 8.7 8.3 5.5 | 0.0 0.0 0.0 0.0 0.0 0.0 0.0 | 22.4 61.0 109.6 178.0 255.5 247.4 166.8 | 0.00 0.00 0.00 0.00 0.00 0.00 0.00 | 26.8 31.5 36.9 39.9 46.9 47.0 50.5 |
| Pulpwood Total | 5 6 7 8 9 10 11 | 440 764 898 1,060 1,064 862 455 | 33 87 154 245 346 330 220 49 | 0 0 0 0 0 0 0 | 898 2,441 4,384 7,122 10,220 9,896 6,673 1,489 656 | 1.5 3.8 6.0 9.3 11.8 11.8 7.5 | 11 19 22 26 27 22 11 | 0.8 2.2 3.8 6.1 8.7 8.3 5.5 | 0.0 0.0 0.0 0.0 0.0 0.0 0.0 | 22.4 61.0 109.6 178.0 255.5 247.4 166.8 37.2 | 0.00 0.00 0.00 0.00 0.00 0.00 0.00 0.00 | 26.8 31.5 36.9 39.9 46.9 47.0 50.5 48.9 |

Wednesday, March 21, 2018

Stratum: Durian 40

Cruise Date: 03/21/2018

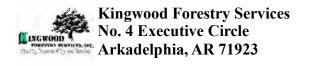
Acres: 40
Plots: 20.00
Cruise Type: Point
Plot Size/BAF: 15.00

Cruiser: BJC

Pine

| Planted Lob | | | Stratum Tota | d | | | | Per Acre | | | Average T | Tree |
|-------------------|-----|-------|--------------|--------|--------|------|-----|----------|---------|---------|-----------|------|
| Topwood Total | 0.0 | 0 | 397 | 0 | 13,654 | 0.0 | 0 | 9.9 | 0.0 | 341.3 | 0.00 | 0.0 |
| Planted Lob Total | 9.2 | 7,907 | 2,698 | 69,981 | 81,817 | 96.3 | 198 | 67.5 | 1,749.5 | 2,045.4 | 0.49 | 35.5 |
| Pine Total | 9.2 | 7,907 | 2,698 | 69,981 | 81,817 | 96.3 | 198 | 67.5 | 1,749.5 | 2,045.4 | 0.49 | 35.5 |
| Stratum Total | 9.2 | 7,907 | 2,698 | 69,981 | 81,817 | 96.3 | 198 | 67.5 | 1,749.5 | 2,045.4 | 0.49 | 35.5 |

ADDITIONAL TIMBER VOLUME REPORT DURIAN VOLUME REPORT #3



Email: arkadelphia@kingwoodforestry.com

Website: www.kingwoodforestry.com

Timber Volume Estimates - Rick & Dale Beeson

Stratum: Durian 40
Acres: 40
Plots: 20

Cruise Date: 03/21/2018
Cruise Type: Point
Plot Size/BAF: 15.00

Cruiser: BJC

Pine

| | | Stratum Tota | l | | | Average Tree | | | |
|---------------|-------|--------------|----------|------|-------|--------------|----------|------|--------|
| Product | Trees | Tons | Doyle BF | BA | Trees | Tons | Doyle BF | DBH | Height |
| Sawtimber | 1,466 | 610 | 55,358 | 31.0 | 37 | 15.3 | 1,384.0 | 12.4 | 23.4 |
| Chip-N-Saw | 777 | 205 | 14,622 | 11.3 | 19 | 5.1 | 365.6 | 10.3 | 20.1 |
| Pulpwood | 5,664 | 1,486 | 0 | 54.0 | 142 | 37.2 | 0.0 | 8.2 | 40.7 |
| Topwood | 0 | 397 | 0 | 0.0 | 0 | 9.9 | 0.0 | 0.0 | 0.0 |
| Class Total | 7,907 | 2,698 | 69,981 | 96.3 | 198 | 67.5 | 1,749.5 | 9.2 | 35.5 |
| | · | | | | | | | | |
| Stratum Total | 7,907 | 2,698 | 69,981 | 96.3 | 198 | 67.5 | 1,749.5 | 9.2 | 35.5 |

NOTICE OF LAND SALES Bid Date: Friday, April 27, 2018 @ 10:00 a.m.

Social Hill Tract Listing #4620 ±40 Acres Central Tract Listing #4622 ±80 Acres

Durian Tract Listing #4623 ±40 Acres

METHOD OF SALE

These tracts will be sold on the basis of lump sum sealed bids. Bids may be submitted on any or all tracts. An offer form is attached. Bids will be opened at the Kingwood Forestry office at #4 Executive Circle, Arkadelphia, Arkansas at 10:00 a.m., Friday, April 27, 2018. Buyers submitting offers are welcome to attend the bid opening. Mailed bids should be addressed to Kingwood Forestry Services, Inc., P.O. Box 65, Arkadelphia, AR 71923 with "Hot Spring County Land Sales" clearly marked in the lower left corner of the envelope to protect the security of the offer. On mailed offers, please call our office prior to bid opening to confirm receipt of offer. Bids may also be delivered by fax to 870-246-3341 or by e mail to Arkadelphia@kingwoodforestry.com. All faxed / e-mailed bids will be immediately acknowledged; please await confirmation that your faxed / e-mailed bid has been received. No verbal telephone bids will be accepted. Anyone submitting an offer for the purchase of these properties will be provided with a summary of bid results.

CONDITIONS OF SALE

- 1. The landowners reserve the right to accept or reject any offer or to reject all offers and to sell in the manner most advantageous to them.
- 2. Offers submitted will remain valid through 10:00 a.m. Wednesday, May 2, 2018. Successful bidder(s) will be notified on or before that time by telephone, fax, or e-mail. Upon acceptance of an offer, a Contract of Sale with earnest money in the amount of ten percent (10%) of purchase price will be executed between the successful bidder and landowners within seven (7) business days. A sample Contract of Sale may be provided in advance upon request. Terms are cash at closing. Closing is expected to be held within forty-five (45) days of offer acceptance.
- 3. Only offers for a specific dollar amount will be accepted. The parcels are being sold in their entirety for single sum(s) and not on a per-acre basis. Advertised acreage is believed to be correct but is not guaranteed. Offer price is for entire tract(s) regardless of acreage. Seller will not provide surveys. The attached maps are thought to be accurate but should not be considered survey plats.
- 4. Conveyance will be by Warranty Deed, subject to all previous mineral conveyances, reservations and exceptions, to any valid rights-of-way, easements, leaseholds, and to any protective covenants or restrictions, which may have been recorded affecting the property, with title assured through seller-provided title insurance policy. No environmental inspection or representation has been or will be made by seller. Seller will convey, without warranty, any mineral rights they may own on the property advertised in this notice.
- 5. Seller will pay prorated property taxes (to date of closing), deed preparation, and one-half (½) of deed stamps. Buyer will pay recording fees and one-half (½) of deed stamps.
- 6. Local title company will conduct the closing with buyer and seller each paying one-half (½) of settlement / closing fee.
- 7. If prospective buyers or their agents wish to inspect the property, such property inspections shall be done at reasonable times during daylight hours. Prospective buyers and their agents understand and acknowledge that while on the property, prospective buyers and their agents assume all liability and shall indemnify Seller and its agents, property managers and Kingwood Forestry Services from and against all claims, demands, or causes of action, of every kind, nature and description relating to its access to or presence on the property.
- 8. Hunting equipment (such as deer stands, feeders, trail cameras, etc.) and any other man-made items found on the property do not convey unless stated otherwise.
- 9. Kingwood Forestry is the real estate firm acting as agent for the seller. All information presented in this prospectus is believed to be accurate. Prospective buyers are advised to verify information presented in this sale notice.
- 10. Questions regarding the land sale should be directed to licensed sales agents Drew Griffin, Jimmy Don Thomas, or Brian Clark of Kingwood Forestry Services at 870-246-5757 or Arkadelphia@kingwoodforestry.com

<u>Notice:</u> Any person receiving this land sale marketing material is considered a prospective buyer for the subject property. Should a prospective buyer or its agents choose to inspect the property, they do so at their own risk and assume all liability and shall indemnify Seller and its agents against any and all claims, demands or causes of action, of every kind, nature and description relating to its access to or presence on the property.

OFFER FORM Bid Date: Friday, April 27, 2018 @ 10:00 a.m.

Social Hill Tract Listing #4620 ±40 Acres Central Tract Listing #4622 ±80 Acres Durian Tract Listing #4623 ±40 Acres

Send Completed Offer Forms to us:

Mail: P.O. Box 65, Arkadelphia, AR 71923

Fax: 870-246-3341

Hand Deliver: #4 Executive Circle, Arkadelphia, AR 71923

E-mail: arkadelphia@kingwoodforestry.com

Reference is made to the attached Kingwood Forestry Services, Inc. Notice of Land Sales. I submit the following as offer(s) for the purchase of tract(s) located in Hot Spring County, Arkansas and further described on the reverse of this offer form (see attached maps and Conditions of Sale):

My offer(s) will remain valid through 10:00 a.m. Wednesday, May 2, 2018. Successful bidder(s) will be notified at or before that time by telephone, fax, or e-mail. If any of my offers are accepted, I am ready, willing, able, and obligated to execute a Contract of Sale within seven (7) business days with earnest money in the amount of ten percent (10%) of purchase price. Closing is expected to be held within forty-five (45) days of offer acceptance. I have read and understand the Method of Sale and Conditions of Sale sections in this notice.

| Send offer form to: | Kingwood Forestry Services, Inc. (Before <u>10:00 a.m.</u> , Friday, April 27, 2018) P. O. Box 65, Arkadelphia, AR 71923 or fax to 870-246-3341 E-mail completed offer form to: arkadelphia@kingwoodforestry.com | | | | | | | |
|------------------------------|--|--------------|------------------|---|--|--|--|--|
| Social Hill Tract (List | ting #4620 - 40 acres, more or le | ess): | <u>\$</u> | _ | | | | |
| Central Tract (Listing | g #4622 - 80 acres, more or less) |): | <u>\$</u> | _ | | | | |
| Durian Tract (Listing | g #4623 - 40 acres, more or less) |): | \$ | | | | | |
| All Tracts Combined | (±160 total acres): | | <u>\$</u> | _ | | | | |
| Date: | | Fax No.: | | _ | | | | |
| Bidder:Pri | inted | Phone No.: _ | | _ | | | | |
| Bidder:Sig | gned | E-mail: | | _ | | | | |
| Address:Str | reet | | City, State, Zip | _ | | | | |
| Offer Acknowledged by A | AREA BELOW FOR K | | | | | | | |
| offer Heime Wieagea by H | Name | | Date | | | | | |

