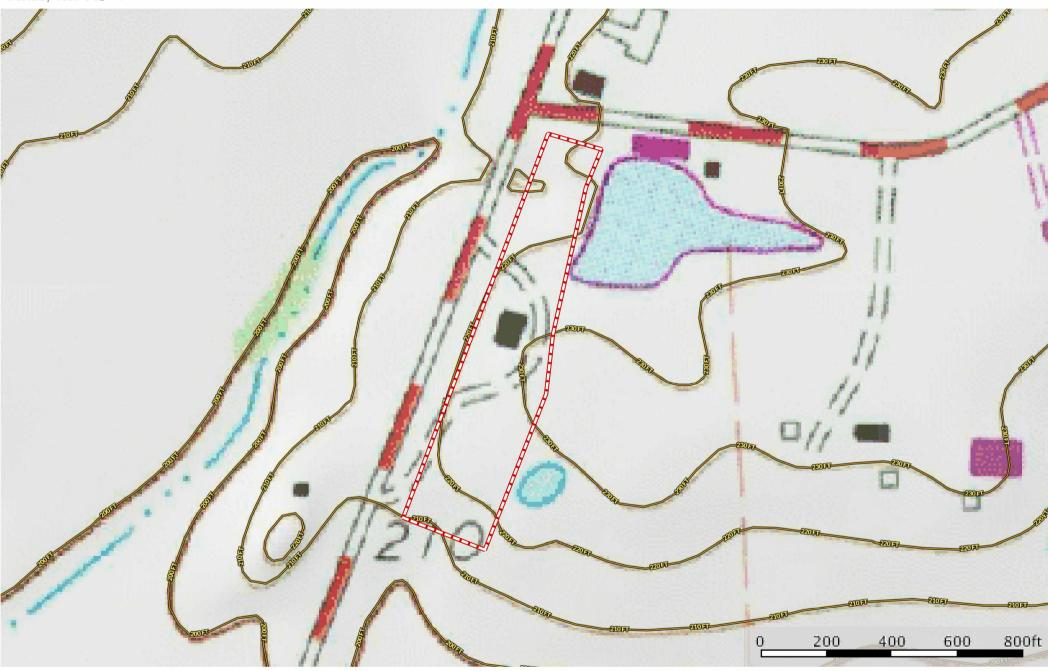


Texas, 4.97 AC +/-

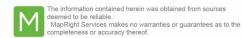






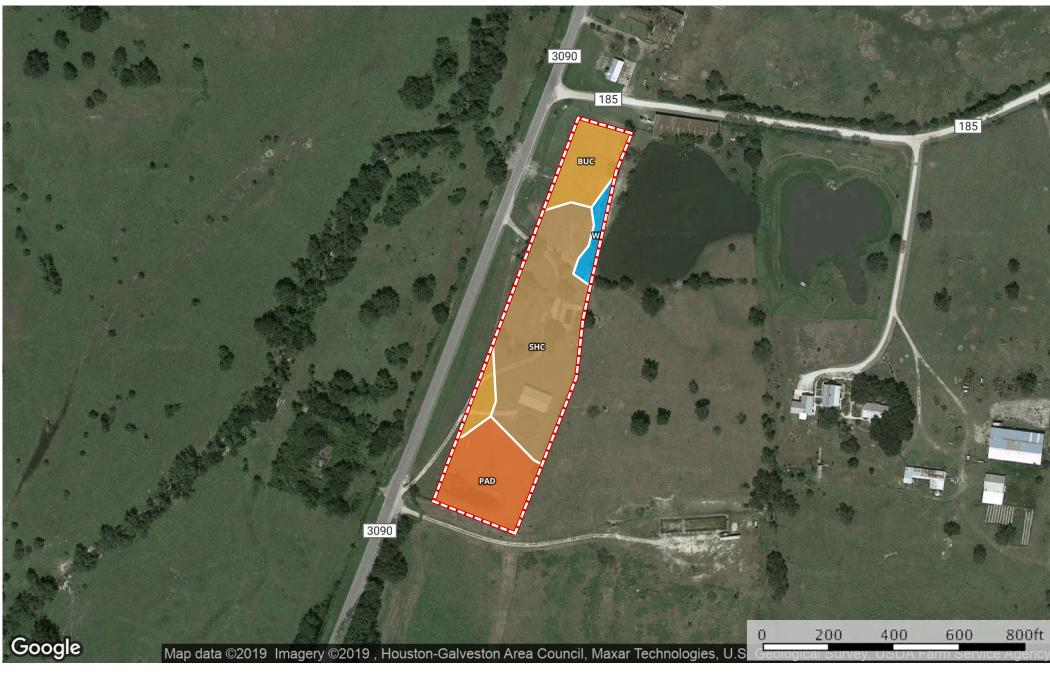






Texas, 4.97 AC +/-









| Boundary 5.0 ac

SOIL CODE	SOIL DESCRIPTION	ACRES	%	CAP
ShC	Shiro loamy fine sand, 1 to 5 percent slopes	2.6	53.04	3e
PaD	Padina loamy fine sand, 1 to 8 percent slopes	1.2	23.83	3e
W	Water	0.2	4.22	-
BuC	Burlewash fine sandy loam, 1 to 5 percent slopes	0.9	18.9	4e
TOTALS		5.0	100%	3.06

Capability Legend												
Increased Limitations and Hazards												
Decreased Adaptability and Freedom of Choice Users												
Land, Capability Class(non-irrigated)	1	2	3	4	5	6	7	8				
'Wild Life'	•	•	•	•	•	•	•	•				
Forestry	•	•	•	•	•	•	•					
Limited	•	•	•	•	•	•	•					
Moderate	•	•	•	•	•	•						
Intense	•	•	•	•	•							
Limited	•	•	•	•								
Moderate	•	•	•									
Intense	•	•										
Very Intense	•											
Grazing Cultivation												

Grazing Cultivation

- (c) climatic limitations (e) susceptibility to erosion
- (s) soil limitations within the rooting zone (w) excess of water