

# GIGLIOTTI SR 64 ACREAGE 28024 SR 64 E., MYAKKA CITY, FL 34251





<b>OFFERING SUMMARY</b> Sale Price:	\$1,400,000.00	<b>PROPERTY OVERVIEW</b> 23.53 Acres agricultural land on SR 64. Well built barndominium. Potential uses include equestrian, plant nursery, general agriculture and single family residential.		
Available SF:		Also available to subdivide. Parcel A: 6.51 acres \$525,000 Parcel B: 10.52 acres \$485,000 Parcel C: 6.51 acres \$400,000		
Lot Size:	23.53 Acres	<ul><li><b>PROPERTY HIGHLIGHTS</b></li><li>Two wells pumps and irrigation in place</li><li>Grove has been cleared and grassed</li></ul>		
Zoning:	А	<ul><li>Two fish ponds</li><li>Well drained and highly useable percentage buildable</li></ul>		
Price / SF:	\$1.37			

FOR MORE INFORMATION

WILLIAM BLALOCK, ALC

941.748.9776 wmb@blalockrealestate.com



# GIGLIOTTI SR 64 ACREAGE 28024 SR 64 E., MYAKKA CITY, FL 34251




FOR MORE INFORMATION

WILLIAM BLALOCK, ALC

941.748.9776 wmb@blalockrealestate.com



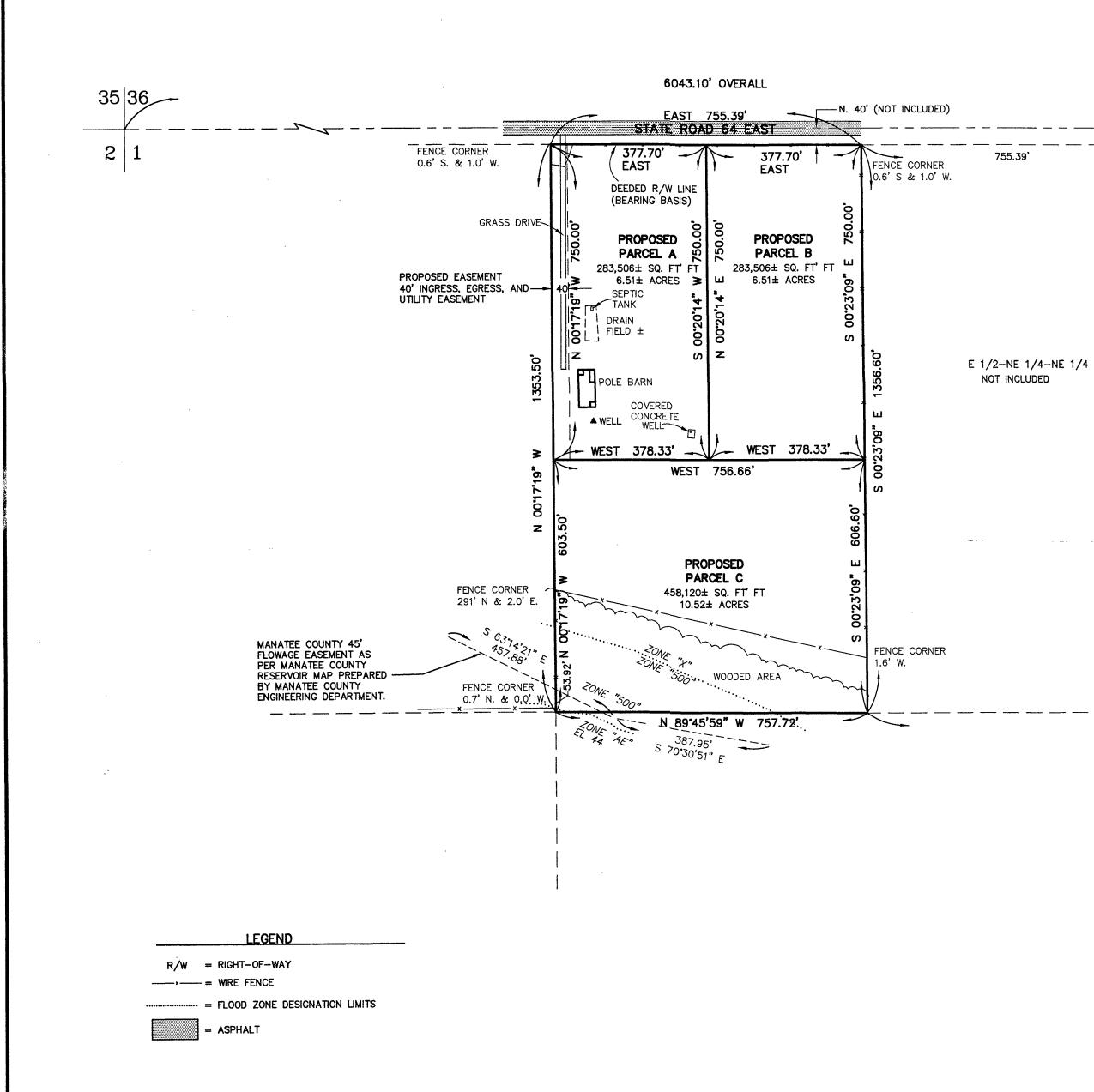
# GIGLIOTTI SR 64 ACREAGE 28024 SR 64 E., MYAKKA CITY, FL 34251




FOR MORE INFORMATION

WILLIAM BLALOCK, ALC

941.748.9776 wmb@blalockrealestate.com





#### DESCRIPTION:

THE WEST 1/2 OF THE NORTHEAST 1/4 OF THE NORTHEAST 1/4 OF SECTION 1, TOWNSHIP 35 SOUTH, RANGE 20 EAST, MANATEE COUNTY FLORIDA. LESS THE NORTH 40 FEET THEREOF FOR STATE ROAD 64.

#### NOTES:

6

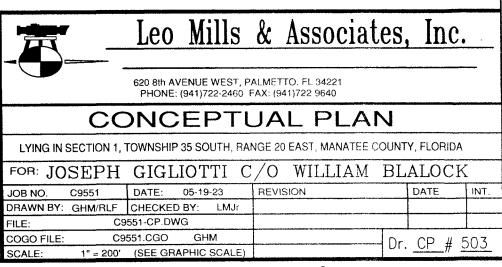
1399.

ш

00\*28'56"

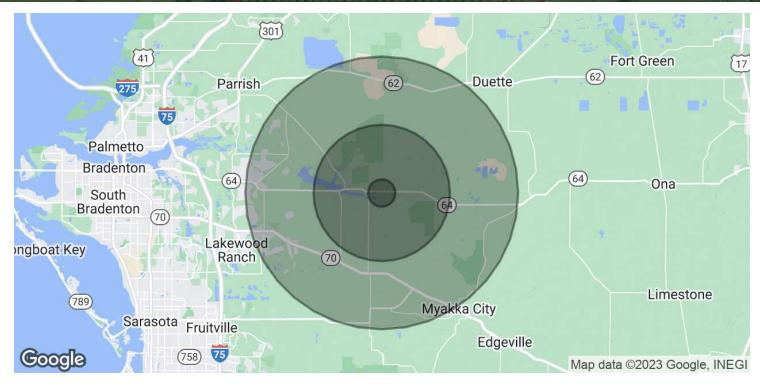
l N

- 1. BEARINGS SHOWN HEREON REFER TO THE SOUTH RIGHT-OF-WAY LINE OF STATE ROAD 64 BEING ASSUMED AS "EAST".
- 2. THE SUBJECT LAND LIES IN ZONE "X", "X-500" & AE OF THE FLOOD INSURANCE RATE MAP (FIRM) NUMBER 12081C0357E (EFFECTIVE DATE 3/17/2014). SUBJECT TO VERIFICATION.
- 3. THIS CONCEPTUAL PLAN HAS BEEN PREPARED WITHOUT THE BENEFIT OF A CURRENT TITLE REPORT AND THEREFORE MAY NOT NECESSARILY INDICATE ALL ENCUMBRANCES ON THE PROPERTY.
- 4. THE DESCRIPTION, THE DIMENSIONS, IMPROVEMENTS, AND ACREAGE SHOWN HEREON ARE BASED ON A PRIOR BOUNDARY SURVEY OF THE SUBJECT PARCEL AS PREPARED IN 11-06-15 BY THIS FIRM.
- 5. THIS CONCEPTUAL PLAN IS INTENDED FOR THE EXCLUSIVE USE OF THOSE CERTIFIED PARTIES APPEARING HEREON.
- 6. THIS CONCEPTUAL PLAN IS INTENDED TO PROVIDE A METHOD FOR CREATING NEW PARCELS THAT CONFORM TO THE EXISTING LAND DEVELOPMENT CODE.
- 7. SUBJECT TO EASEMENTS, DEDICATIONS AND RESTRICTIONS OF RECORD.
- 8. MANATEE COUNTY PROPERTY APPRAISER'S PARCEL IDENTIFICATION NUMBER FOR THIS PARCEL IS NOW OR FORMERLY 282400001.





# GIGLIOTTI SR 64 ACREAGE 28024 SR 64 E., MYAKKA CITY, FL 34251



POPULATION	1 MILE	5 MILES	10 MILES
Total Population	58	3,526	30,974
Average Age	40.6	44.8	44.7
Average Age (Male)	36.3	41.6	45.1
Average Age (Female)	43.2	46.7	44.7
HOUSEHOLDS & INCOME	1 MILE	5 MILES	10 MILES
Total Households	17	1,180	12,117
# of Persons per HH	3.4	3.0	2.6
Average HH Income	\$91,297	\$82,197	\$114,137
Average House Value	\$362,079	\$424,572	\$471,616

 $\star$  Demographic data derived from 2020 ACS - US Census

FOR MORE INFORMATION

WILLIAM BLALOCK, ALC

941.748.9776 wmb@blalockrealestate.com