

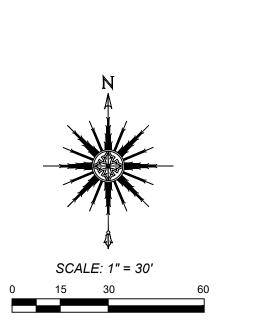
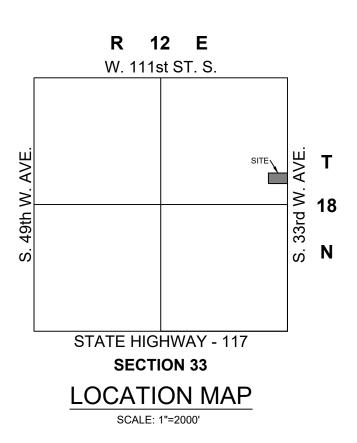
LEGEND	
AC =	AIR CONDITIONER
AD =	AREA INLET
ASP = BC =	AUTO SPRINKLER BOTTOM OF CURB
BC = B/L =	BUILDING LINE
BM =	BENCHMARK
BWF = CATV=	BARBED WIRE FENCE CABLE TV PEDESTAL
CL =	CENTERLINE
CLB =	
CLF = CO =	CHAIN LINK FENCE CLEAN OUT
CPS =	COX POWER SUPPLY
CMP = CPP =	CORRUGATED METAL PIPE CORRUGATED PLASTIC PIPE
DGDI =	DOUBLE GRATE DROP INLET
DIP =	DUCTILE IRON PIPE
EM = EO =	ELECTRIC METER ELECTRIC OUTLET
EPED =	ELECTRIC PEDESTAL
ET =	ELECTRIC TRANSFORMER FINISH FLOOR
FF = FG =	FINISH GRADE
FH =	FIRE HYDRANT
FP = FL =	FLAG POLE FLOWLINE
GM =	GAS METER
GR = GV =	GAS REGULATOR GAS VALVE
GV = GL =	GAS VALVE GROUND LIGHT
GP =	GUARD POST
GUY = HDWL=	GUY ANCHOR HEADWALL
HPP =	HIGH POWER POLE
HPS =	HANDICAP PARKING SIGN
HWF = ICV =	HOG WIRE FENCE IRRIGATION CONTROL VALVE
I.P. =	IRON PIN
(L) = LP =	
(M) =	
MB =	
MRK = MW =	
(P) =	PER PLAT
P/E = PLF =	PIPELINE EASEMENT PLASTIC FENCE
PM =	PARKING METER
PP =	POWER POLE POWER POLE W/ DROP SERVICE
PPD = PPDT=	POWER POLE W/ DROP SERVICE POWER POLE W/ DROP & TRANSFORME
PPLT =	POWER POLE W/ LIGHT & TRANSFORME
PPM = PPNS=	POWER POLE W/ ELECTRIC METER POWER POLE / NO SERVICE
PPT =	POWER POLE W/ TRANSFORMER
RCB = RCP =	REINFORCED CONCRETE BOX REINFORCED CONCRETE PIPE
RCF = RD =	ROOF DRAIN
ROW =	RIGHT-OF-WAY
SSLH = SSMH=	SANITARY SEWER LAMP HOLE SANITARY SEWER MANHOLE
S/B =	SETBACK
SGDI = SH =	SINGLE GRATE DROP INLET SPRINKLER HEAD
SP =	SIGN POST
STMH=	STORM SEWER MANHOLE
STJB = TM =	STORM SEWER JUNCTION BOX TELEPHONE MANHOLE
TPED =	TELEPHONE PEDESTAL
TC = TD =	TOP OF CURB TOP OF DECK
TG =	TOP OF GRATE
TH =	THRESHOLD TOP OF RIM
TR = TS =	TRAFFIC SIGN
TSLP =	TRAFFIC SIGNAL LIGHT POLE
TSPB = TSMH=	TRAFFIC SIGNAL PULL BOX TRAFFIC SIGNAL MANHOLE
TVLT =	TELEPHONE VAULT
TW = U/E =	TOP OF WALL UTILITY EASEMENT
U/E = UM =	UTILITY MARKER
VP =	VENT PIPE
WF = WM =	WATER FAUCET WATER METER
WSE =	WATER SURFACE ELEVATION
WV = WDF =	WATER VALVE WOOD FENCE
(Z) =	ZONING
=	CENTERLINE
—X— = —OC— =	FENCE LINE OVERHEAD COMMUNICATION
-OE - =	OVERHEAD ELECTRIC
-ss- = -st- =	SANITARY SEWER
- ST — = OP/TOE-=	STORM SEWER TOP/TOE OF GROUND SLOPE
-UC =	UNDERGROUND COMMUNICATION
-UE— = -UG— =	UNDERGROUND ELECTRIC UNDERGROUND GAS
-UT— =	UNDERGROUND TELEPHONE
-WL— =	WATERLINE









LEGAL DESCRIPTION - AS PROVIDED - WD BK. 1483, PG. 49

A TRACT OF LAND IN THE SOUTHEAST QUARTER (SE/4) OF THE NORTHEAST QUARTER (NE/4) OF SECTION 33, TOWNSHIP 18 NORTH, RANGE 12 EAST OF THE INDIAN BASE AND MERIDIAN, CREEK COUNTY, STATE OF OKLAHOMA ACCORDING TO THE U.S. GOVERNMENT SURVEY THEREOF, DESCRIBED AS: BEGINNING AT A POINT 1962.63 FEET SOUTH OF THE NORTHEAST CORNER OF SAID SECTION 33; THENCE WEST 396 FEET; THENCE SOUTH 220.29 FEET; THENCE EAST 396 FEET; THENCE NORTH ALONG THE SECTION LINE 220.29 FEET TO THE POINT OF BEGINNING.

SURVEYOR'S NOTES

PREPARED FOR: STEPHEN HALL

PARCEL ID: 190016284, SAPULPA, CREEK COUNTY, OK 74066

BEARINGS ARE BASED UPON THE OKLAHOMA STATE PLANE COORDINATE SYSTEM, (3501 OK N), NORTH AMERICAN DATUM 1983 (NAD83).

EASEMENTS PROVIDED IN TITLE COMMITMENT BY AMERICAN SECURITY TITLE INSURANCE COMPANY AND OKLAHOMA CITY ABSTRACT & TITLE CO. ARE SHOWN OR NOTED HEREON. EASEMENTS MAY EXIST THAT ARE NOT SHOWN.

REFER TO CURRENT ZONING FOR NEW CONSTRUCTION GUIDELINES.

🕀 = SET 3/8" IRON PIN W/ GREEN "FRITZ CA5848" CAP OR MAG NAIL W/ "FRITZ CA5848" WASHER AT ALL CORNERS UNLESS OTHERWISE NOTED OR SHOWN HEREON.

GROSS LAND AREA: 87,234.8 SQ. FEET OR 2.00 ACRES

WE HAVE EXAMINED A MAP BY THE FEDERAL EMERGENCY MANAGEMENT AGENCY, FLOOD INSURANCE RATE MAP, CREEK COUNTY, OKLAHOMA, UNINCORPORATED AREAS, COMMUNITY PANEL NO. 40037C0310D - MAY 17, 2009, WHICH INDICATES THE SUBJECT PROPERTY TO BE WITHIN UNSHADED ZONE X (AREAS DETERMINED TO BE OUTSIDE THE 0.2% ANNUAL CHANCE FLOODPLAIN).

LAST SITE VISIT: MAY 10, 2024.


UNDERGROUND UTILITIES SHOWN HEREON WERE DERIVED FROM OBSERVABLE FIELD EVIDENCE. ALL UTILITIES MAY NOT BE SHOWN - CALL OKIE 1-800-522-6543!

ADJOINING PROPERTIES HAVE EVIDENCE OF A GAS SERVICE LINE, TELEPHONE/CABLE LINES AND POSSIBLY A WATER LINE RUNNING ALONG THE ROAD. SUBJECT PROPERTY IS NOT CURRENTLY BEING MAINTAINED, INFRASTRUCTURE FEATURES MAY NOT HAVE BEEN VISIBLE.

CERTIFICATE OF SURVEY

FRITZ LAND SURVEYING, LLC AND THE UNDERSIGNED PROFESSIONAL LAND SURVEYOR, UNDER CERTIFICATE OF AUTHORIZATION CA #5848, DO HEREBY STATE THAT THIS PLAT OF SURVEY IS A TRUE AND ACCURATE REPRESENTATION OF THE SURVEY MADE ON THE GROUND AND OF THE FACTS AS FOUND AT THE TIME OF THE SURVEY AND THAT THIS PLAT MEETS OR EXCEEDS THE MINIMUM TECHNICAL STANDARDS ADOPTED BY THE OKLAHOMA STATE BOARD OF LICENSURE FOR PROFESSIONAL ENGINEERS AND LAND SURVEYORS.

WITNESS MY HAND AND SEAL THIS 16th DAY OF MAY, 2024.





RE\

PARCEL ID: 190016284, SAPULPA, CREEK COUNTY, OK 74066			
/EY: DCH DATE: 05.10.2024	PREPARED BY: FRITZ LAND SURVEYING, LLC		
T: RLL DATE: 05.13.2024	524 E. MAIN ST., JENKS, OK 74037		
OVED: PLS DATE: 05.16.2024	PH: 918-528-5121 FRITZLANDSURVEYING@GMAIL.COM		
PROJECT NO.: 24178	C.A. # 5848 EXPIRES: 6-30-2024		