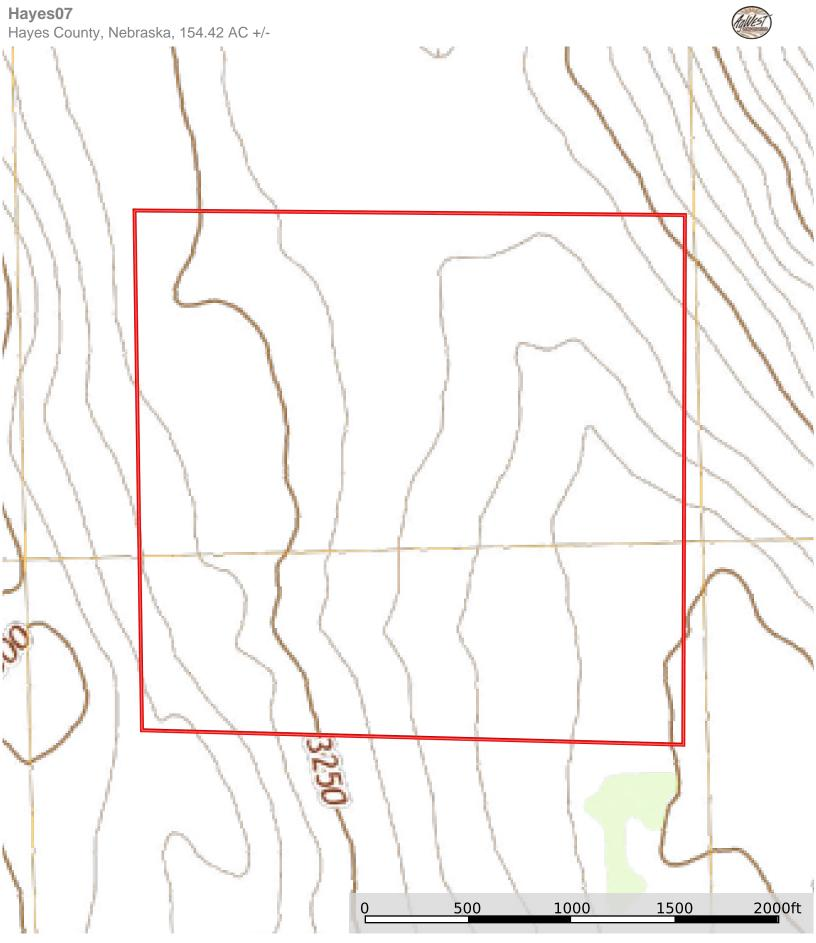


D Boundary







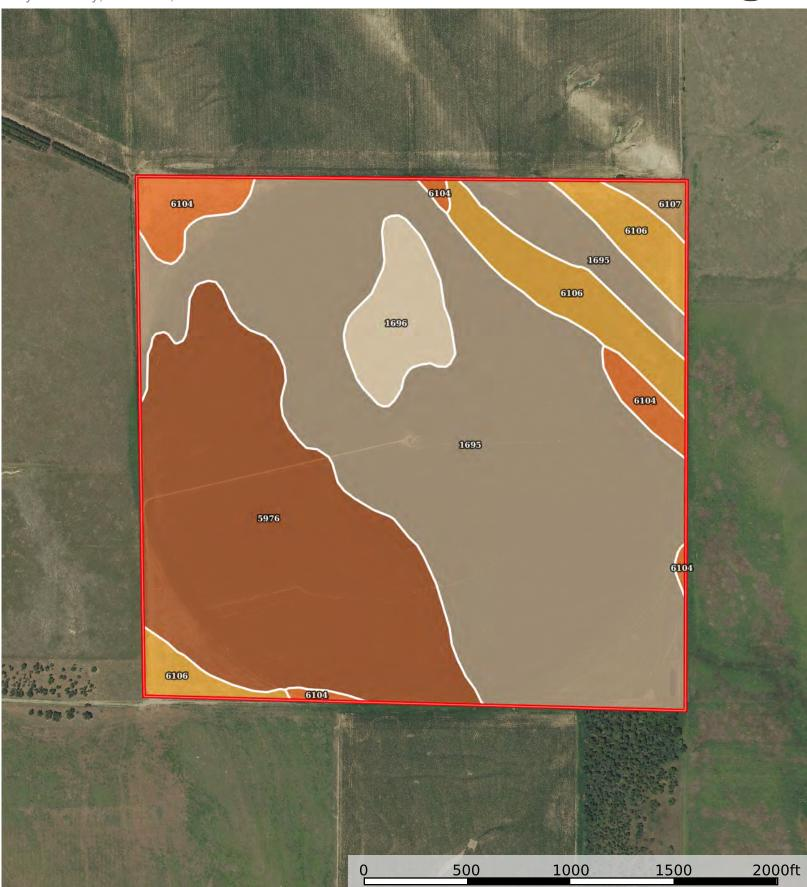
D Boundary



# Hayes07

Hayes County, Nebraska, 154.42 AC +/-





D Boundary



#### |D Boundary 154.31 ac

SOIL CODE	SOIL DESCRIPTION	ACRES	%	CPI	NCCPI	CAP
1695	McCash very fine sandy loam, 0 to 1 percent slopes	83.15	53.89	0	39	2c
5976	Jayem loamy very fine sand, 0 to 3 percent slopes	44.21	28.65	0	40	3e
6106	Sarben loamy very fine sand, 6 to 9 percent slopes	12.92	8.37	0	37	4e
1696	McCash very fine sandy loam, 1 to 3 percent slopes	6.6	4.28	0	57	2e
6104	Sarben loamy very fine sand, 3 to 6 percent slopes	6.14	3.98	0	38	4e
6107	Sarben loamy very fine sand, 9 to 20 percent slopes	1.29	0.84	0	38	6e
TOTALS		154.3 1(*)	100%	-	39.84	2.57

(\*) Total acres may differ in the second decimal compared to the sum of each acreage soil. This is due to a round error because we only show the acres of each soil with two decimal.

## **Capability Legend**

Increased Limitations and Hazards

Decreased Adaptability and Freedom of Choice Users

Land, Capability									
	1	2	3	4	5	6	7	8	
'Wild Life'									
Forestry					•				
Limited						+			
Moderate									
Intense									
Limited		•							
Moderate	٠								
Intense									
Very Intense									

#### **Grazing Cultivation**

- (c) climatic limitations (e) susceptibility to erosion
- (s) soil limitations within the rooting zone (w) excess of water

#### Hayes07 Hayes County, Nebraska, 154.42 AC +/-



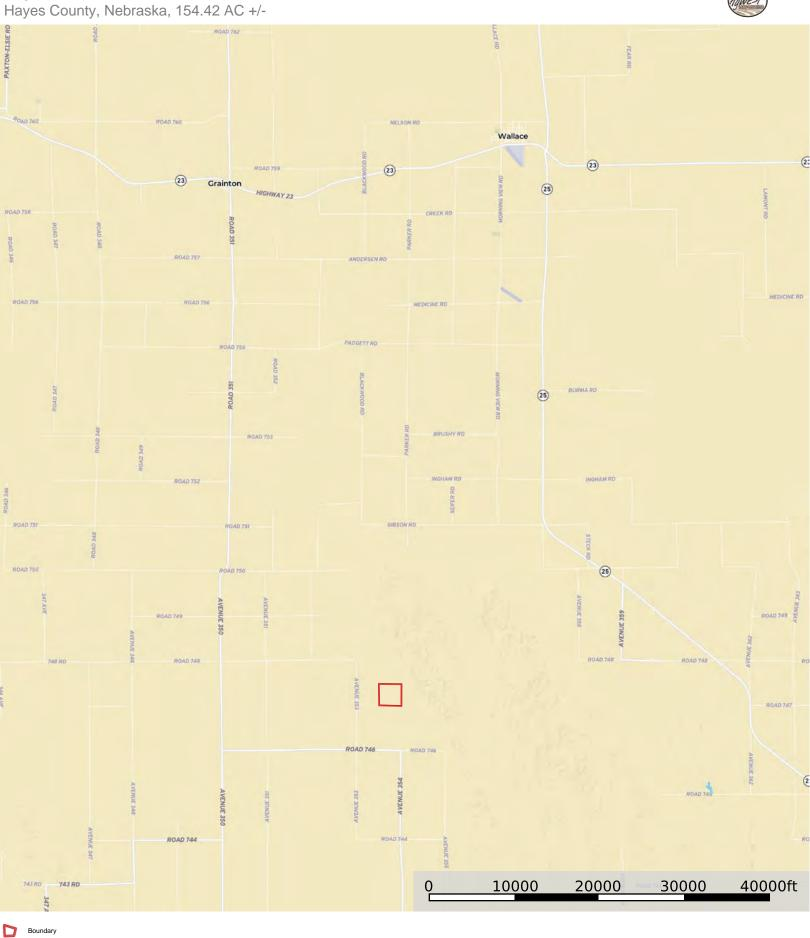


D Boundary



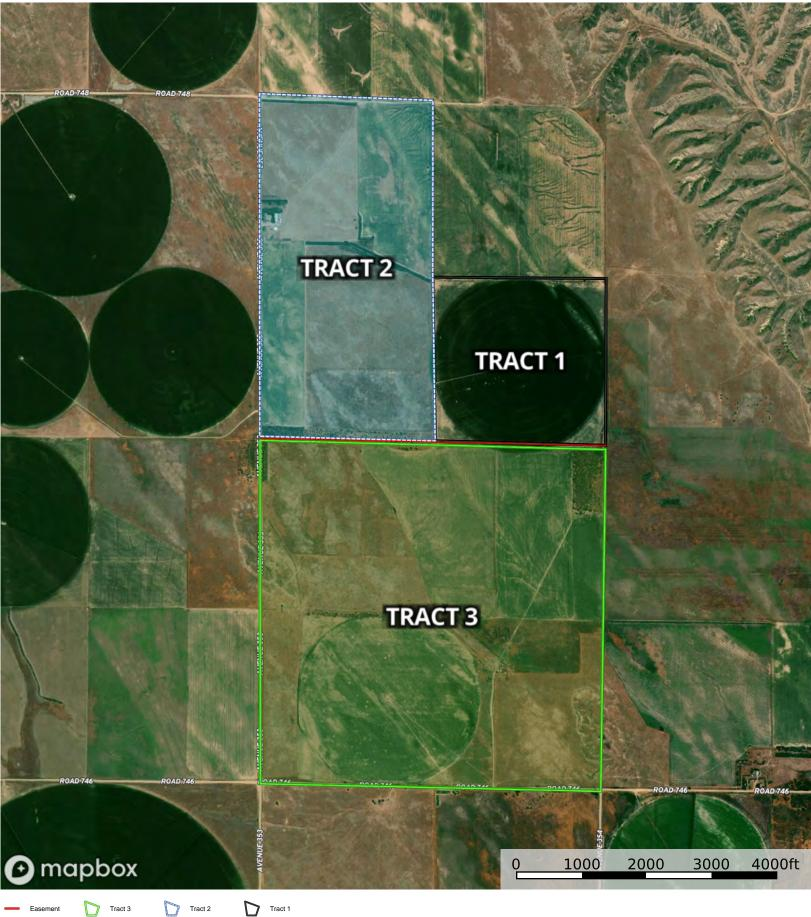


### Hayes07









Jeff Moon P: 308-995-8067 AgWestLand.com

Tract 3

Fasement

415 W 4th Ave PO Box 1098

Tract 1

id.

The information contained herein was obtained from sources deemed to be reliable. Land id<sup>TM</sup> Services makes no warranties or guarantees as to the completeness or accuracy thereof.