We know this land.





The Dirt Dog

304 S. WILLOW AVENUE

TAMPA, FL 33606

813.287.8787

Property Description



PROPERTY DESCRIPTION

Silverstein Ranch is an approximately 300-acre ranch located on 40th Street in Live Oak. The ranch consists of mostly improved pasture with some woods. Improvements include three storage buildings and one ten-inch well.

It is zoned A-1 (Agriculture) and has a future land use of Agriculture-1 (one unit per five acres), making it ideal for farming, ranching, or future agricultural ventures. Historically, the ranch has been used for cattle grazing and hay production. It's fenced and cross-fenced.

This property is primed for active agricultural production and opportunities for expansion into hay production, livestock operations, or additional ventures. The soils consist of predominantly Blanton-Alpin-Bonneau Complex (Hydric Group A). There is minimal wetland presence with some areas classified as hydric.

LOCATION DESCRIPTION

The subject property is located at 14720 40th Street, Live Oak (Suwannee County), 32060. Access to the ranch is via 40th St (Harrell Road).

It's within close proximity to major roads and highways, being only four minutes to I-10 and six minutes to US-90, providing easy logistics and transportation. It is within driving distance to most major cities: Gainesville (1 hour 20 minutes), Tallahassee (1 hour 25 minutes), Jacksonville (1 hour 25 minutes), Ocala (1 hour 45 minutes), Orlando (2 hours 50 minutes), and Tampa (3 hours).

Property Size: 299.25± Acres


Future Land Use: Agriculture 1 (1 dwelling unit per 5 acres)

Contact Broker For Pricing Broker Contact Info Richie Timmons Advisor

813.287.8787 x116 richie@thedirtdog.com



Property Photo





Additional Property Photos





SILVERSTEIN RANCH // 14720 40TH STREET LIVE OAK, FL 32060 -

Aerial





5 SILVERSTEIN RANCH // 14720 40TH STREET LIVE OAK, FL 32060 -

Aerials (cont.)

section and

299.2± ACRES

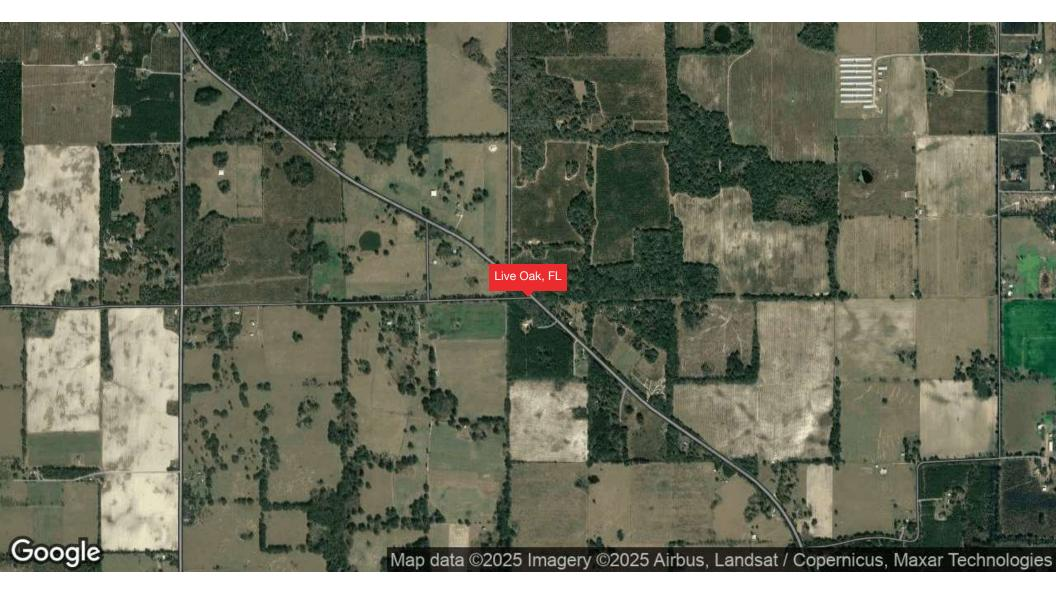
40TH ST



SILVERSTEIN RANCH // 14720 40TH STREET LIVE OAK, FL 32060 -6

The Dirt Dog 🤳

Regional Map





7

Location Map

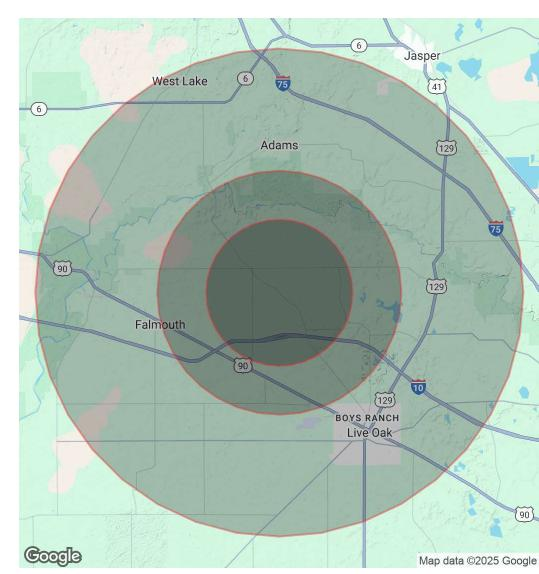


The Dirt Dog

Demographics Map & Report

POPULATION	3 MILES	5 MILES	10 MILES
Total Population	1,115	3,984	21,631
Average Age	43	42	42
Average Age (Male)	42	42	41
Average Age (Female)	43	43	43
HOUSEHOLDS & INCOME	3 MILES	5 MILES	10 MILES
Total Households	426	1,526	8,264
# of Persons per HH	2.6	2.6	2.6
Average HH Income	\$68,471	\$71,433	\$72,601
Average House Value	\$176,791	\$163,774	\$165,771

Demographics data derived from AlphaMap





Confidentiality & Disclaimer

All materials and information received or derived from Eshenbaugh Land Company, LLC its directors, officers, agents, advisors, affiliates and/or any third party sources are provided without representation or warranty as to completeness , veracity, or accuracy, condition of the property, compliance or lack of compliance with applicable governmental requirements, developability or suitability, financial performance of the property, projected financial performance of the property for any party's intended use or any and all other matters.

Neither Eshenbaugh Land Company, LLC its directors, officers, agents, advisors, or affiliates makes any representation or warranty, express or implied, as to accuracy or completeness of the any materials or information provided, derived, or received. Materials and information from any source, whether written or verbal, that may be furnished for review are not a substitute for a party's active conduct of its own due diligence to determine these and other matters of significance to such party. Eshenbaugh Land Company, LLC will not investigate or verify any such matters or conduct due diligence for a party unless otherwise agreed in writing. EACH PARTY SHALL CONDUCT ITS OWN INDEPENDENT INVESTIGATION AND DUE DILIGENCE.

Any party contemplating or under contract or in escrow for a transaction is urged to verify all information and to conduct their own inspections and investigations including through appropriate third party independent professionals selected by such party. All financial data should be verified by the party including by obtaining and reading applicable documents and reports and consulting appropriate independent professionals. Eshenbaugh Land Company, LLC makes no warranties and/or representations regarding the veracity, completeness, or relevance of any financial data or assumptions. Eshenbaugh Land Company, LLC does not serve as a financial advisor to any party regarding any proposed transaction. All data and assumptions regarding financial performance, including that used for financial modeling purposes, may differ from actual data or performance. Any estimates of market rents and/or projected rents that may be provided to a party do not necessarily mean that rents can be established at or increased to that level. Parties must evaluate any applicable contractual and governmental limitations as well as market conditions,vacancy factors and other issues in order to determine rents from or for the property.

Legal questions should be discussed by the party with an attorney. Tax questions should be discussed by the party with a certified public accountant or tax attorney. Title questions should be discussed by the party with a title officer or attorney. Questions regarding the condition of the property and whether the property complies with applicable governmental requirements should be discussed by the party with appropriate engineers, architects, contractors, other consultants and governmental agencies. All properties and services are marketed by Eshenbaugh Land Company, LLC in compliance with all applicable fair housing and equal opportunity laws.

Eshenbaugh Land Company is a licensed real estate brokerage firm in Florida and William A. Eshenbaugh is the broker of record.

